

Definition of the CRMarchaeo

An Extension of CRMbase to support the archaeological excavation process

Approved by CIDOC CRM - SIG

Editorial Status: Stable

Version 2.1 March 2024

Contributors: Eleni Christaki, Martin Doerr, Achille Felicetti, Sorin Hermon, Gerald Hiebel, Athina Kritsotaki, Anja Masur, Keith May, Christian-Emil Ore, Paola Ronzino, Wolfgang Schmidle, Maria Theodoridou, Despoina Tsiafaki, and others.

Index

Introduction	4
Scope	4
Status	4
Naming Conventions	4
Allen Operators	5
Class and Property hierarchies	6
CRMarchaeo class hierarchy, aligned with portions from the CRMsci and the CRMbase class hierarchies	7
List of external classes used in CRMarcheo	9
CRMarchaeo property hierarchy, aligned with portions from the CRMsci and the CRMbase property hierarchies	10
List of external properties used in CRMarchaeo	12
Graphical overview	13
Class and property usage examples	16
CRMarchaeo Class Declarations	22
A1 Excavation Processing Unit	23
A2 Stratigraphic Volume Unit	24
A3 Stratigraphic Interface	24
A4 Stratigraphic Genesis	25
A5 Stratigraphic Modification	25
A6 Group Declaration Event	26
A7 Embedding	26
A8 Stratigraphic Unit	27
A9 Archaeological Excavation	27
A10 Excavation Interface	28
CRMarchaeo Property Declarations	29
AP1 produced (was produced by)	30
AP2 discarded (was discarded by)	30
AP3 investigated (was investigated by)	30
AP4 produced surface (was surface produced by)	31
AP5 removed part or all of (was partially or totally removed by)	31
AP6 intended to approximate (was approximated by)	32
AP7 produced (was produced by)	33
AP8 disturbed (was disturbed by)	33
AP9 took matter from (provided matter to)	34
AP10 destroyed (was destroyed by)	34
AP11 has physical relation to (is physical relation from)	35
AP12 confines (is confined by)	36
AP13 has stratigraphic relation to (is stratigraphic relation of)	36
AP13.2 justified by (is justification of)	37
AP15 is or contains remains of (is or has remains contained in)	37
AP16 assigned attribute to (was attributed by)	38
AP17 is found by (found)	38

AP18 is embedding of (is embedded)	39
AP19 is embedding in (contains embedding)	39
AP21 contains (is contained in)	39
AP22 is equal in time to	40
AP23 finishes (is finished by)	41
AP24 starts (is started by)	41
AP25 occurs during (includes)	42
AP26 overlaps in time with (is overlapped in time by)	43
AP27 meets in time with (is met in time by)	43
AP28 occurs before (occurs after)	44
AP29 appears in	45
AP30 restricted to	45
AP31 typical for	46
AP32 discarded into (was discarded by)	46
Bibliography	48

Introduction

Scope

This document presents CRM*archaeo*, an extension of CRMbase created to support the archaeological excavation process and all the various entities and activities related to it. The model has been created starting from standards and models already in use by national and international cultural heritage institutions and has evolved through deep analysis of existing metadata from real archaeological documentation. It has been enriched by continuous collaboration with various communities of archaeologists from different countries and schools. Furthermore, it takes advantage of the concepts provided by CRM*sci*, from which it inherits and extends most of the geological and stratigraphic principles that govern archaeological stratigraphy.

CRM*archaeo* intends to provide all necessary tools to manage and integrate existing documentation in order to formalise knowledge extracted from observations and interpretations made by archaeologists, recorded in various ways and adopting different standards. In this sense, its purpose is to facilitate the semantic encoding, exchange, interoperability and access of existing archaeological documentation.

CRM*archaeo* takes inspiration from the basic idea on which archaeology is based according to Harris [Harris 1989], that the features of an archaeological site are to be found in the stratified context, which is investigated by an archaeological excavation. It takes into account the physical arrangement of archaeological stratification and the events that led to the formation of a particular stratigraphic situation. The model comprises entities and properties for describing stratigraphic genesis and modifications and the natural phenomena or human intervention that led to their creation, the nature and shape of existing stratifications and surfaces, and the analysis of the human remains, or artefacts found within the strata. This will enable archaeologists to determine the relative chronological order in which stratification was formed. The interpretation of the chronological sequences, also based on the space-time analysis of a specific site, provides all the elements needed for the reconstruction of the identity, life, beliefs, behaviour and activities of a given group of people in the past in that specific place.

Furthermore, the model provides the ability to document the various aspects of an archaeological excavation process, including the technical details concerning different methods of excavation, the reasons for their application and the observations made by archaeologists during their activities in the field in a transparent way. This approach allows the creation of objective documentation that guarantees the scientific validity of the results, making them revisable following further investigations and reusable in different research contexts, in order to answer further (and potentially different) research questions.

One of the most important goals of the model is to overcome the differences resulting from the application of different excavation techniques and procedures, e.g. from different traditions and schools of archaeology, revealing the common ways of thinking that characterise the stratigraphic excavation. This will serve to provide a unified view that can express the common concepts without imposing any specific recording or investigation technique on stratigraphic activity and will also provide a sound basis for the integration of various methods.

From a technical point of view, the model provides conceptual descriptions of classes and properties in an encodingagnostic formalism, inherited from CRMbase, allowing implementation of its concepts and relationships by the use of various languages and formal encodings (such as RDF and OWL), thereby providing maximum flexibility for operations of mapping and conversion and giving IT experts the freedom to implement it in the way they prefer.

Status

CRM*archaeo* is the result of collaboration between many cultural heritage institutions and the unifying efforts of numerous European projects, including ARIADNE.¹ The first need that the model attempts to meet is to create a common ground for the integration of archaeological records on every level, from raw excavation data to official documentation produced according to national and institutional standards. This document describes a community model, which has been approved by CRM SIG to be formally and methodologically compatible with CRMbase. However, in a broader sense, it is always open to any possible integration and addition that may become necessary as a result of its practical use on real archaeological problems on a large scale. The model is intended to be maintained and promoted as an international standard.

Naming Conventions

All the declared classes were given both a name and an identifier constructed according to the conventions used in the CRMbase model. For classes, that identifier consists of the letter A followed by a number. Resulting properties were also given a name and an identifier, constructed according to the same conventions. That identifier consists of the letters AP,

¹ ARIADNE: Advanced Research Infrastructure for Archaeological Dataset Networking in Europe, <u>http://www.ariadne-infrastructure.eu/</u> [Accessed 24 April 2023]

followed by a number, which in turn is followed by the letter "i" every time the property is mentioned "backwards", i.e., from target to domain (inverse link). "A" and "AP" do not have any other meaning. They correspond respectively to letters "E" and "P" in the CRMbase naming conventions, where "E" originally meant "entity" (although the CRMbase "entities" are now consistently called "classes"), and "P" means "property". Whenever CRMbase classes are used in our model, they are named by the name they have in the original CRMbase. CRMsci classes and properties are referred with their respective names, classes denoted by S and properties by O.

Allen Operators

In CRMbase, the seven properties originally representing the Allen Operators (Allen, 1983), which, in their turn, represent all possible topological relations between time intervals, have been replaced with eight new temporal operators (P173–P176 and P182–P185) that, in distinction to the Allen operators, aim to represent the natural fuzziness of real-world temporal extents. The Allen operator modelling artificially assumes that temporal extents have hard and exact beginning and end boundaries. That is to say, it assumes that different temporal intervals match exactly at end points or not at all. The Allen operators are useful and, in some fields, widely adopted for modelling of temporal relations. For example, within archaeological documentation, Allen Operators still have a great deal of utility and are broadly used, because they often fit to relationships in the traditional conceptions of cultural periods. Other cases in cultural heritage documentation call out the fact that the boundaries of temporal extents often do slightly overlap and therefore require representation in this regard. Further, formulating constraints of temporal relations via Allen Operators, as they can be derived from historical facts, often require logical "or" combinations, which are hard to be implemented effectively in common knowledge representation frameworks.

The eight new temporal operators in CRMbase allow for the representation of such 'fuzzy' temporal boundary interrelations and for formulating all Allen Operators using logical "and" combinations. Precise boundaries appear as limit values of fuzzy boundaries. Therefore, formulating the Allen Operators with the new temporal operators constitute a 'fuzzy-value' generalisation of the Allen Operators. Users of CRMbase or extensions who wish to continue using the Allen operators may refer to the CRM extension CRMarchaeo where this modelling is preserved and can still be applied with a new set of properties (AP22–AP28).

The relation between the new CRM temporal operators (P173–P176 and P182–P185) and the old properties representing Allen operators (P114–P120) is not that of a one-to-one correspondence. Each of the original properties implies one or more of the new properties, and thus make them subproperties of the implied new ones. For example, AP28 [was P120] *occurs before (occurs after)* is a subproperty of the new property P183 *ends before the start of (starts after the end of)*. In the case of the three Allen operators "starts", "finishes" and "equal to", the two related temporal entities respectively share a temporal start point, end point or both. Sharing a start point can be expressed by the use of the property *P175 starts before or with the start of* and its inverse *P175i starts after or with the start of* and correspondingly when representing the fact of sharing a temporal end point *P184i ends before or with the end of* and *P184i ends with or after the end of*. Thus, for example, *AP22 is equal in time to* has P175, P175i, P184, P184i as superproperties.

The full mapping of the original CRMbase properties (P114-P120) representing the Allen Operators to the new "fuzzy" properties is described in appendix "Deprecated classes and properties" of CRMbase version 7.1.2 which describes the deprecated classes and properties from the previous official version and how to transition from the old representation to the new one. The "is a" relationships between the original properties representing the Allen Operators and the new "fuzzy" properties in CRMbase are fully declared in the CRMarchaeo property scope notes to further aid interoperability.

The concept of fuzzy temporal borders is explained in the introduction to CRMbase (available in CRM 7.1.2), section Introduction to the basic concepts, subsection Temporal Relation Primitives based on fuzzy boundaries.²

² Also, in CRM 7.1.1, and CRM 7.1.3, in the same section.

Class and Property hierarchies

The CRMbase model declares no "attributes" at all (except implicitly in its "scope notes" for classes), but regards any information element as a "property" (or "relationship") between two classes. For CRMarchaeo, the semantics are therefore rendered as properties, according to the same principles as the CRMbase model.

Although they do not provide comprehensive definitions, compact mono hierarchical presentations of the class and property IsA hierarchies have been found to significantly aid in the comprehension and navigation of the model, and are therefore provided below.

The class hierarchy presented below has the following format:

- Each line begins with a unique class identifier, consisting of a number preceded by the appropriate letter "E" (CRMbase), "A" (CRMarchaeo), "S" (CRMsci)
- A series of hyphens ("-") follows the unique class identifier, indicating the hierarchical position of the class in the IsA hierarchy.
- The English name of the class appears to the right of the hyphens.
- The index is ordered by hierarchical level, in a "depth first" manner, from the smaller to the larger sub hierarchies.
- Classes that appear in more than one position in the class hierarchy as a result of multiple inheritance are shown in an italic typeface.

CRMarchaeo class hierarchy, aligned with portions from the CRMsci and the CRMbase class hierarchies

This class hierarchy lists:

- all classes declared in CRMarchaeo,
- all classes declared in CRMsci version 2.0 and CRMbase version 7.1.2 that are declared as superclasses of classes declared in the CRMarchaeo,
- all classes declared in CRMsci version 2.0 or CRMbase version 7.1.2 that are either domain or range for a property declared in the CRMarchaeo,
- all classes declared in CRMsci version 2.0 and CRMbase version 7.1.2 that are either domain or range for a property declared in CRMsci version 2.0 or CRMbase version 7.1.2 that is declared as a superproperty of a property declared in the CRMarchaeo,
- all classes declared in CRMsci version 2.0 and CRMbase version 7.1.2 that are either domain or range for a property that is part of a complete path of which a property declared in CRMarchaeo is declared to be a shortcut.

Table 1: Class Hierarchy

E1	CRM E	ntity						
E2	-	Tempor	al Entity					
E4	-	-	Period					
E5	-	-	-	Event				
E7	-	-	-	-	Activity	,		
S 1	-	-	-	-	_	Matter	Rem	oval
<u>A1</u>	-	-	-	-	-	-	Exe	cavation Processing Unit
E13	-	-	-	-	-	Attribut	te As	signment
<u>A6</u>	-	-	-	-	-	-	Gro	Dup Declaration Event
S 4	-	-	-	-	-	-	Ob	servation
<u>A1</u>	-	-	-	-	-	-	-	Excavation Processing Unit
<u>A9</u>	-	-	-	-	-	-	-	Archaeological Observation
S19	-	-	-	-	-	-	-	Encounter Event
S18	-	-	-	-	Alteratio			
<u>A5</u>	-	-	-	-	-	Stratigr		c Modification
<u>A4</u>	-	-	-	-	-	-	Str	atigraphic Genesis
S17	-	-	-	-	-	Physica		
<u>A4</u>	-	-	-	-	-	-	Str	atigraphic Genesis
E63	-	-	-	-	Beginni	ng of Ex	isten	ce
S17	-	-	-	-	-	Physica	al Ge	nesis
<u>A4</u>	-	-	-	-	-	-	Str	atigraphic Genesis
E12	-	-	-	-	-	Product	tion	
<u>A1</u>	-	-	-	-	-	-	Exe	cavation Processing Unit
E11	-	-	-	-	Modific	ation		
E12	-	-	-	-	-	Produc	tion	
<u>A1</u>	-	-	-	-	-	-	Exe	cavation Processing Unit
E64	-	-	-	-	End of I	Existence	e	
<u>A1</u>	-	-	-	-	-	Excava	tion .	Processing Unit
E92	-	Spaceti	me volun	ne				
E4	-	-	Period					
E5	-	-	-	Event				
E7	-	-	-	-	Activity			
S 1	-	-	-	-	-	Matter	Rem	oval
<u>A1</u>	-	-	-	-	-	-	Exe	cavation Processing Unit
E13	-	-	-	-	-	Attribut	te As	signment
<u>A6</u>	-	-	-	-	-	-	Gre	oup Declaration Event

E1 CDM Entity

S4ObservationA9Cexcutation Processing UnitA9Archaeological ObservationS18Archaeological ObservationA4AlterationA5Stratigraphic ModificationA4Stratigraphic GenesisS17Stratigraphic GenesisA4Stratigraphic GenesisA4Stratigraphic GenesisA4Stratigraphic GenesisA4Stratigraphic GenesisA4S17Excavation Processing UnitE12S11Excavation Processing UnitE12E11Excavation Processing UnitE12E11Excavation Processing UnitE12E11E11E11E11E11E11E11E11 <th>S4</th> <th></th> <th></th> <th></th> <th></th> <th></th> <th></th> <th>Obser</th> <th>ation</th> <th></th>	S4							Obser	ation	
Δ9 ·		-	-	-	-	-	-	-		ation Processing Unit
S19 - - - Alteration S18 - - - Alteration A4 - - - Stratigraphic Modification A4 - - - Stratigraphic Genesis S17 - - - Stratigraphic Genesis A4 - - - Physical Genesis A4 - - - Stratigraphic Genesis A4 - - - Physical Genesis A4 - - - Stratigraphic Genesis A1 - - - Production A1 - - - Production A1 - - - - Excavation Processing Unit E12 - - - - Excavation Processing Unit E14 - - - - Excavation Processing Unit E14 - - - - Excavation Processing Unit E17 - Persister - -		-	-	-	-	-	-	-		
S18Alteration $A5$ Stratigraphic GenesisS17Physical GenesisS44Stratigraphic GenesisA4Physical GenesisC41Physical GenesisC42Physical GenesisC43Stratigraphic GenesisC44Stratigraphic GenesisC41Ecavation Processing UnitC11Ecavation Processing UnitC11Ecavation Processing UnitC12Ecavation Processing UnitC13Ecavation Processing UnitC14Ecavation Processing UnitC15Ecavation Processing UnitC16Ecavation Processing UnitC17-Persistent HemC10Ecavation Processing UnitC11Stratigraphic GenesisC11Ecavation Processing UnitC12Ecavation Processing UnitC13Stratigraphic CenericC14Stratigraphic CenericC15Stratigraphic Ceneric <t< td=""><td></td><td>-</td><td>-</td><td>-</td><td>-</td><td>-</td><td>-</td><td>-</td><td></td><td></td></t<>		-	-	-	-	-	-	-		
$\Delta 4$ ·····Stratigraphic Modification $\Delta 4$ ·······Stratigraphic Genesis $\Delta 4$ ······Stratigraphic Genesis $\Delta 4$ ······Stratigraphic Genesis $\Delta 4$ ······Stratigraphic Genesis $\Delta 4$ ······Stratigraphic Genesis $\Delta 4$ ······· $\Delta 4$ ······Stratigraphic Genesis $\Delta 4$ ········ $\Delta 4$ ········ $\Delta 4$ ········ $\Delta 1$ </td <td></td> <td>-</td> <td>-</td> <td>-</td> <td>-</td> <td>Alterat</td> <td>tion</td> <td></td> <td></td> <td></td>		-	-	-	-	Alterat	tion			
S17 - - - Physical Genesis Ad - - - Stratigraphic Genesis G3 - - - Physical Genesis S17 - - - Physical Genesis S14 - - - Physical Genesis Ad - - - Stratigraphic Genesis Ad - - - Production A1 - - - Production A1 - - - Production A1 - - - - Eccavation Processing Unit E64 - - - - Eccavation Processing Unit E77 - Persistem Trem - - Eccavation Processing Unit E77 - Persistem Trem - - Eccavation Processing Unit E18 - - Thing - Site E26 - - Noutro f Matter Eccavation Interface E24 - - -		-	-	-	-	-	Stratig	graphic M	odificati	on
Ada - - - Stratigraphic Genesis E63 - - - Beginning of Existence S17 - - - Physical Genesis Ada - - - Stratigraphic Genesis Ada - - - Stratigraphic Genesis Ada - - - Stratigraphic Genesis E12 - - - Stratigraphic Genesis E11 - - - Stratigraphic Genesis E12 - - - Ecavation Processing Unit E13 - - - Fecavation Processing Unit	<u>A4</u>	-	-	-	-	-	-	Stratig	raphic G	enesis
E63 - - - Beginning of Existence S17 - - - Physical Genesis $A4$ - - - Stratigraphic Genesis E12 - - - Production A1 - - - Production A1 - - - Production E12 - - - Production A1 - - - Production A1 - - - Ecavation Processing Unit E64 - - - Ecavation Processing Unit E77 - Persistent Item - - Ecavation Processing Unit E77 - Persistent Item - - Ecavation Processing Unit E10 - - Material Substantial - Ecavation Processing Unit E70 - - Mount of Matter - Ecavation Interface E10 - - Physical Thing - Ecavation Interface E27	S17	-	-	-	-	-	Physic	al Genesi	s	
S17 - - - Physical Genesis Ad - - Stratigraphic Genesis F12 - - - Stratigraphic Genesis A1 - - - Stratigraphic Genesis A1 - - - Excavation Processing Unit E11 - - - Production A1 - - - Production A1 - - - Excavation Processing Unit E64 - - - Excavation Processing Unit E77 - Persister: - Excavation Processing Unit E77 - Persister: - - Excavation Interface E77 - - Physical Feature - Excavation Interface	<u>A4</u>	-	-	-	-	-		-	raphic G	enesis
$\overrightarrow{A4}$ Stratigraphic GenesisE12ProductionA1ProductionA1ProductionA1ProductionA1ProductionA1ProductionA1ProductionA1ProductionA1ProductionA1ProductionA1ProductionA1ProductionA1ProductionA1E4F77.Presistent tremE18E26E27A10E24A10A10 </td <td>E63</td> <td>-</td> <td>-</td> <td>-</td> <td>-</td> <td>Beginn</td> <td>ning of E</td> <td>xistence</td> <td></td> <td></td>	E63	-	-	-	-	Beginn	ning of E	xistence		
E12ProductionAINodificationE11ModificationE12ProductionAIProductionAIExcavation Processing UnitE64E70Excavation Processing UnitE77-Persistent ItemE70Amount of MatterE70Physical ThingS10Physical FeatureE70Physical FeatureE70Physical FeatureE71Physical FeatureE72Physical FeatureE73E74SiteE75E74Excavation InterfaceE75Excavation InterfaceE24SiteE77Excavation InterfaceE25Excavation InterfaceE26SiteE27Excavation InterfaceE30SiteE10	S17	-	-	-	-	-	Physic			
AIExcavation Processing UnitE11ModificationE12ProductionAIExcavation Processing UnitE64Excavation Processing UnitE64Excavation Processing UnitE64Excavation Processing UnitE77-Persistem-Excavation Processing UnitE77-Persistem-Excavation Processing UnitE77-Persistem-Excavation Processing UnitE70Persistem-E71-Persistem-Excavation Processing UnitE72Material SubstantialE18Amount of MatterE18Physical ThingE26Physical FeatureE19Naman-Made FeatureA10Human-Made FeatureA10Excavation InterfaceE24Excavation InterfaceE27Stratigraphic UnitA10Excavation InterfaceE27Stratigraphic UnitA10Stratigraphic UnitA11Stra		-	-	-	-	-		-	raphic G	enesis
E11ModificationE12Production All Excavation Processing UnitE64 All Excavation Processing UnitE77-Persistent ItemE70ThingE71Naterial SubstantialS10Material SubstantialS11E26Physical FeatureE27Physical FeatureE27S10SiteE27SiteE27Physical FeatureAll0Excavation InterfaceE24All0Excavation InterfaceE24All0Excavation InterfaceE25Excavation InterfaceAll0Excavation InterfaceS20SiteE27Excavation InterfaceS20Excavation InterfaceS20Excavation InterfaceS2		-	-	-	-	-				
E12Production Al Excavation Processing UnitE64Excavation Processing UnitE74Excavation Processing UnitE77.Persistent ItemExcavation Processing UnitE77.Persistent ItemE70Material SubstantialS10S11S12E18E26E27E26E27E26E18E27A10E24A10A10A10 <t< td=""><td></td><td>-</td><td>-</td><td>-</td><td>-</td><td>-</td><td></td><td>Excava</td><td>tion Pro</td><td>cessing Unit</td></t<>		-	-	-	-	-		Excava	tion Pro	cessing Unit
AIExcavation Processing UnitE64End of Existence AI End of Existence AI E77-Persistent ItemE70ThingS10Amount of MatterE18Amount of MatterE18Amount of MatterE18Physical ThingE26E27E26E27E26E27E26E27E26E27E26E27E26E27E24E25E10E27E10E27E27E27E10		-	-	-	-	Modifi				
E64End of ExistenceA1Excavation Processing UnitE77-Persistent ItemE70ThingF71Material SubstantialS10Amount of MatterE18Amount of MatterE26Physical ThingE27Physical ThingE25E25E14E25E26E27E28E29E25E26E27E28E29E20E21E22E32E41E52E32E41E41E52 <tr< td=""><td></td><td>-</td><td>-</td><td>-</td><td>-</td><td>-</td><td>Produ</td><td></td><td>. D</td><td>• • • •</td></tr<>		-	-	-	-	-	Produ		. D	• • • •
$\underline{A1}$ Excavation Processing Unit $\overline{E70}$ -Persistent Item $\overline{E70}$ This $\overline{S10}$ Material Substantial $\overline{S11}$ Amount of Matter $\overline{E18}$ Physical Thing $\overline{E26}$ Physical Feature $\overline{E27}$ $\overline{E27}$ $\overline{E10}$ Site $\overline{E27}$ $\overline{E10}$ $\overline{E12}$ <		-	-	-	-	-	-		tion Pro	cessing Unit
E77.Persistent ItemE70ThingS10Material SubstantialS11E18Amount of MatterE18Physical ThingE26E27E26E27E18E26E27E26E27E26E27E27E27E24E25E30E410E310E410E410 </td <td></td> <td>-</td> <td>-</td> <td>-</td> <td>-</td> <td>•</td> <td></td> <td></td> <td></td> <td>T:4</td>		-	-	-	-	•				T:4
E70-ThingS10Material SubstantialS11Amount of MatterE18Physical FeatureE18Physical FeatureE26SiteE27SiteE25Excavation InterfaceE10Excavation InterfaceE25Excavation InterfaceE24Excavation InterfaceE25Excavation InterfaceE26Excavation InterfaceE27Excavation InterfaceS20Rigid Physical FeatureA10SiteA10SiteA10SiteA10SiteA10SiteA11SiteA22Stratigraphic UnitA3SiteS11Segment of MatterA11<		-	- D	-	-	-	Excav	ation Proc	cessing C	Init
S10Material SubstantialS11Amount of MatterE18Physical ThingE26Physical FeatureE27SiteE25SiteE24Excavation InterfaceE24Excavation InterfaceE25Excavation InterfaceE24Physical Human-Made FeatureA10Rigid Physical FeatureA10Excavation InterfaceS20Rigid Physical FeatureA10SiteA10Rigid Physical FeatureA210SiteA10SiteA210SiteA210SiteA210SiteA210SiteA210SiteA22SiteS13Segment of MatterS14SiteS13-<		-	Persis							
S11Amount of MatterE18Physical ThingE26Physical FeatureE27SiteE25Human-Made FeatureA10Physical Human-Made FeatureE24Excavation InterfaceE24Physical Human-Made FeatureA10Rigid Physical FeatureE27E28Rigid Physical FeatureE29S20SiteA10S21SiteA10SiteA10SiteA10SiteA10SiteA10SiteA10SiteA10SiteA10SiteA10SiteA10SiteA11SiteS15-		-	-	Thing		1.0.1				
E18Physical ThingE26Physical FeatureE27SiteE27SiteE25Human-Made FeatureA10Physical Human-Made ThingE25Physical Human-Made FeatureA10S20Rigid Physical FeatureA10Rigid Physical FeatureE27SiteA10SiteA10Rigid Physical FeatureE27SiteA10SiteA10SiteA10SiteA10SiteA10SiteA10SiteA10SiteA10SiteA10SiteA11SiteA22SiteS15SiteS15Si		-	-	-	Materia					
E26Physical FeatureE27SiteE25SiteE25Human-Made FeatureA10Excavation InterfaceE24Physical Human-Made ThingE25Human-Made FeatureA10Human-Made FeatureE24Human-Made FeatureE25E26Human-Made FeatureE27E27SiteA10SiteA10SiteA10SiteA10SiteA10SiteA10SiteA10SiteA11SiteA2SiteA2SiteA2SiteA11SiteA11Artheological ObservationA11<		-	-	-	-					
E27SiteE25Human-Made FeatureA10Physical Human-Made ThingE24Human-Made FeatureA10Human-Made FeatureA10Human-Made FeatureA10Human-Made FeatureA10Excavation InterfaceS20SiteA10SiteA10SiteA10SiteS20SiteA10SiteA10SiteA10SiteA10SiteA10SiteA10SiteA10SiteA11Sitaigraphic UnitA2A2Sitaigraphic Volume UnitA3Sitaigraphic InterfaceS15-ObservatioSitaigraphic InterfaceS15 <t< td=""><td></td><td>-</td><td>-</td><td>-</td><td>-</td><td>Physic</td><td>-</td><td></td><td></td><td></td></t<>		-	-	-	-	Physic	-			
E25Human-Made FeatureA10Physical Human-Made ThingE24Physical Human-Made ThingE25Human-Made FeatureA10Excavation InterfaceS20Rigid Physical FeatureE27SiteA10SiteA10SiteA10SiteA10SiteA10SiteA10SiteA10SiteA10SiteA10SiteA11SiteA2SiteA2SiteA2SiteS15-Observal:Segment of MatterS15Matter RemovalA1Excavation Processing UnitS13Excavation EventS44Excavation EventS44	E26	-	-	-	-	-	Physic	cal Feature	e	
A10Excavation InterfaceE24Physical Human-Made ThingE25Human-Made FeatureA10Human-Made FeatureS20Rigid Physical FeatureE27SiteA10SiteA10SiteA10SiteA10SiteA10SiteA10SiteA10SiteA10SiteA110SiteA210SiteA210SiteA211SiteA22SiteA23SiteS15-Observal-EntiveS15SiteS15SiteS15SiteS15SiteS16SiteS17SiteS18	E27	-	-	-	-	-	-	Site		
E24Physical Human-Made ThingE25Human-Made FeatureA10Human-Made FeatureS20Rigid Physical FeatureE27Rigid Physical FeatureE27SiteA10SiteA10SiteA10SiteA10SiteA10SiteA10SiteA23EmbeddingA2Stratigraphic Volume UnitA3Stratigraphic InterfaceS22Stratigraphic InterfaceS15-Observal-EntityStratigraphic InterfaceS15Matter RemovalStratigraphic InterfaceS15Matter RemovalA1Excavation Processing UnitE13ObservationS46Excavation EventS46<	E25	-	-	-	-	-	-	Human	-Made F	Feature
E25Human-Made FeatureA10Excavation InterfaceS20Rigid Physical FeatureE27SiteA10SiteA10SiteA10SiteA10SiteA10Stratigraphic UnitA7Stratigraphic UnitA7Stratigraphic Volume UnitA7Stratigraphic Volume UnitA7Stratigraphic Volume UnitA7Stratigraphic Volume UnitA7Stratigraphic Volume UnitA3Stratigraphic Volume UnitA3Stratigraphic Volume UnitA3Stratigraphic Volume UnitA3Stratigraphic Volume UnitA3Stratigraphic Volume UnitA3Stratigraphic Volume UnitA1Matter RemovalA1	<u>A10</u>	-	-	-	-	-	-	-	Excava	ation Interface
$\underline{A10}$ Excavation Interface $S20$ Rigid Physical Feature $E27$ Site $A10$ Site $A10$ Stratigraphic Unit $A10$ Stratigraphic Unit $A10$ Stratigraphic Unit $A2$ Stratigraphic Volume Unit $A7$ Stratigraphic Volume Unit $A2$ Stratigraphic Volume Unit $A2$ Stratigraphic Volume Unit $A2$ Stratigraphic Volume Unit $A3$ Stratigraphic Interface $S22$ Stratigraphic Volume Unit $A3$ Stratigraphic Interface $S15$ -ObservativeStratigraphic Interface $S15$ Stratigraphic Interface $S15$ -ObservativeStratigraphic Interface $S15$ Matter Removal- $S11$ Stratigraphic Interface $A1$ Observation Processing Unit <td< td=""><td>E24</td><td>-</td><td>-</td><td>-</td><td>-</td><td>-</td><td>Physic</td><td>al Humar</td><td>n-Made T</td><td>Thing</td></td<>	E24	-	-	-	-	-	Physic	al Humar	n-Made T	Thing
S20Rigid Physical FeatureE27SiteA10SiteA10Stratigraphic InterfaceA8Stratigraphic UnitA7Stratigraphic UnitA7Stratigraphic UnitA2Stratigraphic Volume UnitA3Stratigraphic InterfaceS22Segment of MatterS15-Observable EntitySegment of MatterS15Segment of MatterS16Segment of MatterS17Segment of MatterS18Segment of MatterS17Segment of MatterS18Segment of MatterS17Segment of MatterS18Segment of MatterS18Segment of MatterS18Segment of Segment of Segm	E25	-	-	-	-	-	-	Human	n-Made F	Feature
E27SiteA10Excavation InterfaceA8Stratigraphic UnitA7EmbeddingA2EmbeddingA2Stratigraphic Volume UnitA3Stratigraphic InterfaceS22Segment of MatterS15-Observable EntitySegment of MatterS15Segment of MatterS16Segment of MatterS17Segment of MatterS18Segment of MatterS17Segment of MatterS18Segment of MatterS19Segment of NoterS18S17Segment of NoterS18Segment of NoterS18Segment of NoterS19Segment EventS18Segment Event<	<u>A10</u>	-	-	-	-	-	-	-	Excave	ation Interface
A10Excavation InterfaceA8Stratigraphic UnitA7Stratigraphic UnitA2EmbeddingA2Stratigraphic Volume UnitA3Stratigraphic InterfaceS22Segment of MatterS15-Observable EntitySegment of MatterE5ActivitySegment of MatterS1Segment of MatterA1Excavation Processing UnitE13Excavation EventS4Excavation Processing UnitA2Excavation Processing UnitA1Excavation Processing UnitA9Excavation Processing UnitA9Excavation Processing UnitA9Excavation Processing UnitA9Excavation Processing UnitA9Encounter Event	S20	-	-	-	-	-	-	Rigid F	Physical 1	Feature
A8Stratigraphic Unit $A7$ Embedding $A2$ Embedding $A2$ Stratigraphic Volume Unit $A3$ Stratigraphic Volume Unit $A3$ Stratigraphic Interface $S22$ Stratigraphic Interface $S15$ -Observable EntitySegment of Matter $E5$ EventSegment of Matter $E13$ ActivitySegment of Matter $S11$ ActivitySegment of Matter $E13$ ActivityExcavation Processing Unit $E13$ ObservationEvent $S4$ Excavation Processing Unit $A2$ Excavation Processing Unit $A1$ Excavation Processing Unit $A9$ Encounter Event $S18$ $A5$ - <td>E27</td> <td>-</td> <td>-</td> <td>-</td> <td>-</td> <td>-</td> <td>-</td> <td>-</td> <td>Site</td> <td></td>	E27	-	-	-	-	-	-	-	Site	
$\underline{A2}$ Stratigraphic Volume Unit $\underline{A3}$ Stratigraphic Interface $\underline{S22}$ Segment of Matter $\underline{S15}$ -Observable EntitySegment of Matter $\underline{E5}$ EventSegment of Matter $\underline{E7}$ Matter Removal $\underline{A1}$ Matter Removal $\underline{A1}$ Matter Removal $\underline{A1}$ $\underline{C6}$ Matter Removal $\underline{A1}$ Matter Removal $\underline{A1}$ $\underline{C6}$ Matter Removal $\underline{A1}$ $\underline{A1}$ <th< td=""><td></td><td>-</td><td>-</td><td>-</td><td>-</td><td>-</td><td>-</td><td>-</td><td></td><td></td></th<>		-	-	-	-	-	-	-		
$\underline{A2}$ Stratigraphic Volume Unit $\underline{A3}$ Stratigraphic Interface $\underline{S22}$ Segment of Matter $\underline{S15}$ -Observable EntitySegment of Matter $\underline{E5}$ EventSegment of Matter $\underline{E7}$ Matter Removal $\underline{A1}$ Matter Removal $\underline{A1}$ Matter Removal $\underline{A1}$ $\underline{C6}$ Matter Removal $\underline{A1}$ Matter Removal $\underline{A1}$ $\underline{C6}$ Matter Removal $\underline{A1}$ $\underline{A1}$ <th< td=""><td><u>A8</u></td><td>-</td><td>-</td><td>-</td><td>-</td><td>-</td><td>-</td><td>-</td><td>Stratig</td><td></td></th<>	<u>A8</u>	-	-	-	-	-	-	-	Stratig	
$\underline{A3}$ Stratigraphic Interface $S22$ Segment of Matter $S15$ -Observable Entity $E5$ $Event$ $E7$ Activity $S1$ $E7$ $A1$ $A1$ $A1$ $A6$ $A6$ $A6$ $A6$ $A6$ $A6$ $A6$ $A6$ $A6$ $S4$ $A6$ $A1$ $A1$ $A1$ $A1$ $A2$ $A1$ $A9$ $A1$ $A2$ $A1$ $A2$ $A1$ $A2$ $A2$ $A2$ $A3$ $A2$	$\frac{A'}{A2}$	-	-	-	-	-	-	-	-	
S22Segment of MatterS15-Observable EntityE5EventE7ActivityS1E13A1E7A1E13E13A6S4A1S4A1A1S19S18A5Stratigraphic Modification		-	-	-	-	-	-	-	-	
S15-Observable EntityE5 $Event$ E7 $Activity$ S1 $Activity$ S1 $A1$ $A1$ $A1$ $A1$ $A1$ $A6$ $A6$ $A4$ $A4$ $A1$ $A1$ $A1$ $A1$ $A1$ $A1$ $A1$ $A2$ $A1$ $A2$ $A2$ $A2$ $A2$ $A2$ $A2$ $A3$ $A1$ $A2$ $A1$ $A2$ $A2$ $A2$ $A2$ $A3$ $A5$ $A5$ <		_	_	_	_	_	_	_	Segme	
E5-EventE7 $Activity$ S1 $Activity$ S1 $Matter Removal$ $A1$ E13 $A6$ $A6$ $A1$ $A6$ $A1$ $A1$ $A9$ $A1$ $A7$ $A7$ - $A7$ <t< td=""><td></td><td>_</td><td>Ohsei</td><td>- wahle Ent</td><td>-</td><td></td><td></td><td></td><td>Segure</td><td></td></t<>		_	Ohsei	- wahle Ent	-				Segure	
E7ActivityS1 $Matter Removal$ A1 $Excavation Processing Unit$ E13 $Excavation Processing Unit$ A6 $Group Declaration Event$ S4 $Observation$ A1 $Excavation Processing Unit$ A9 $Observation$ S19 $Atteration$ S18 $Atteration$ A5 $Stratigraphic Modification$		-	Obser		ity					
S1Matter Removal $A1$ $Excavation Processing Unit$ E13 $Attribute Assignment$ $A6$ $Group Declaration Event$ S4Observation $A1$ $Atchaeological Observation$ $A1$ $Archaeological Observation$ S19 $Encounter Event$ S18 $Stratigraphic Modification$		-	-	Eveni	Antinita					
A1Excavation Processing UnitE13Attribute Assignment $A6$ Group Declaration EventS4Observation $A1$ $A9$ S18Alteration $A5$ Stratigraphic Modification		-	-	-	Activity		D	.1		
E13Attribute AssignmentA6Attribute AssignmentS4Group Declaration EventS4ObservationA1Excavation Processing UnitA9Excavation Processing UnitS19Encounter EventS18AlterationA5Stratigraphic Modification		-	-	-	-				cessina I	Init
$\underline{A6}$ Group Declaration Event $S4$ Observation $\underline{A1}$ Observation $\underline{A9}$ $S19$ $S18$ Alteration $\underline{A5}$ Stratigraphic Modification		_	_	_	-					
S4ObservationA1Excavation Processing UnitA9Archaeological ObservationS19Encounter EventS18Stratigraphic Modification		_	_	_	-				t	
A1Excavation Processing UnitA9Archaeological ObservationS19Encounter EventS18AlterationA5Stratigraphic Modification		_	-	-	-	-				
A9Archaeological ObservationS19Encounter EventS18AlterationA5Stratigraphic Modification		-	-	-	-	-	-		tion Pro	cessing Unit
S18AlterationA5Stratigraphic Modification		-	-	-	-	-	-			
A5 Stratigraphic Modification	S19	-	-	-	-	-	-	Encour	iter Even	ıt
	S18	-	-	-	Alterat	ion				
<u>A4</u> Stratigraphic Genesis		-	-	-	-	Stratig				
	<u>A4</u>	-	-	-	-	-	Stratig	graphic G	enesis	

S17	-	-	-	-	Physica	al Genes		
<u>A4</u>	-	-	-	-	-	Stratig	graphic G	enesis
E63	-	-	-	Beginn	ing of Ex	istence		
S17	-	-	-	-	Physica	al Genes	sis	
<u>A4</u>	-	-	-	-	-	Stratig	graphic G	enesis
E12	-	-	-	-	Produc	ction		
<u>A1</u>	-	-	-	-	-	Excav	ation Pro	cessing Unit
E11	-	-	-	Modific	cation			
E12	-	-	-	-	Produc	etion		
<u>A1</u>	-	-	-	-	-	Excav	ation Pro	cessing Unit
E64	-	-	-	End of	Existence	ę		
<u>A1</u>	-	-	-	-	Excava	tion Pro	ocessing U	Unit
S10	-	-	Materi	al Substat	ntial			
S11	-	-	-	Amount	t of Matte	er		
E18	-	-	-	Physica	al Thing			
E26	-	-	-	-	Physica	al Featu	re	
E25	-	-	-	-	-		n-Made H	Feature
<u>A10</u>	-	-	-	-	-	-	Excave	ation Interface
E24	-	-	-	-	Physica	al Huma	n-Made T	
E25	-	-	-	-	-		n-Made H	
<u>A10</u>	-	-	-	-	-	-	Excave	ation Interface
S20	-	-	-	-	-	Rigid	Physical .	•
A10	-	-	-	-	-	-		ation Interface
<u>A8</u>	-	-	-	-	-	-	Stratig	raphic Unit
<u>A7</u>	-	-	-	-	-	-	-	Embedding
<u>A2</u>	-	-	-	-	-	-	-	Stratigraphic Volume Unit
<u>A3</u>	-	-	-	-	-	-	-	Stratigraphic Interface
S22	-	-	-	-	-	-	Segme	nt of Matter
E53	-	Place						
S20	-	-	Rigid I	Physical F	Feature			
E27	-	-	-	Site		_		
<u>A10</u>	-	-	-		tion Inter			
<u>A8</u>	-	-	-	Stratigi	raphic U			
<u>A7</u>	-	-	-	- Embedding - Stratigraphic Volume Unit				
<u>A2</u> A3	-	-	-	-				111
	-	-	-	-		raphic Ii	nerjace	
S22	-	-	-	Segmen	it of Mati	ter		

List of external classes used in CRMarcheo

Table 2: List of external classes grouped by model and ordered by model and then by class identifier.

Class ID	Class name	Model	Version
E2	Temporal Entity	CRMbase	7.1.2
E4	Period	CRMbase	7.1.2
E5	Event	CRMbase	7.1.2
E7	Activity	CRMbase	7.1.2
E11	Modification	CRMbase	7.1.2
E12	Production	CRMbase	7.1.2
E13	Attribute Assignment	CRMbase	7.1.2

E18	Physical Thing	CRMbase	7.1.2
E26	Physical Feature	CRMbase	7.1.2
E27	Site	CRMbase	7.1.2
E53	Place	CRMbase	7.1.2
E55	Туре	CRMbase	7.1.2
E64	End of Existence	CRMbase	7.1.2
S1	Matter Removal	CRMsci	2.0
S4	Observation	CRMsci	2.0
S10	Material Substantial	CRMsci	2.0
S11	Amount of Matter	CRMsci	2.0
S15	Observable Entity	CRMsci	2.0
S17	Physical Genesis	CRMsci	2.0
S18	Alteration	CRMsci	2.0
S19	Encounter Event	CRMsci	2.0
S20	Rigid Physical Feature	CRMsci	2.0
S22	Segment of Matter	CRMsci	2.0

CRMarchaeo property hierarchy, aligned with portions from the CRMsci and the CRMbase property hierarchies

This property hierarchy lists:

- all properties declared in CRMarchaeo,
- all properties declared in CRMsci version 2.0 and CRMbase version 7.1.2 that are declared as superproperties of properties declared in CRMarchaeo,
- all properties declared in CRMsci version 2.0 and CRMbase version 7.1.2 that are part of a complete path of which a property declared in CRMarchaeo, is declared to be a shortcut.

Table 3: Property Hierarchy

O2 <u>AP1</u> <u>AP2</u> P12 P31 P108	 removed (was removed by) produced (was produced by) discarded (was discarded by) occurred in the presence of (was present at) has modified (was modified by) - has produced (was produced by) 	S1 Matter Removal A1 Excavation Processing Unit A1 Excavation Processing Unit E5 Event E11 Modification E12 Production	S11 Amount of Matter S11 Amount of Matter S11 Amount of Matter E77 Persistent Item E18 Physical Thing E24 Physical Human-Made Thing
<u>AP4</u>	produced surface (was surface produced by)	A1 Excavation Processing Unit	A10 Excavation Interface
P31	- brought into existence (was brought into existence by):	E63 Beginning of Existence	E77 Persistent Item
P108	has produced (was produced by)	E12 Production	E24 Physical Human-Made Thing
<u>AP4</u>	produced surface (was surface produced by)	A1 Excavation Processing Unit	A10 Excavation Interface
P93	- took out of existence (was taken out of existence by)	E64 End of Existence	E77 Persistent Item
<u>AP10</u>	destroyed (was destroyed by)	A1 Excavation Processing Unit	S22 Segment of Matter
01	diminished (was diminished by)	S1 Matter Removal	S10 Material Substantial
<u>AP5</u>	- removed part or all of (was partially or totally removed by)	A1 Excavation Processing Unit	A8 Stratigraphic Unit
O18	altered (was altered by)	S18 Alteration	E18 Physical Thing

017	- generated (was generated by)	S17 Physical Genesis	E18 Physical Thing
<u>AP7</u>	 - produced (was produced by) 	A4 Stratigraphic Genesis	A8 Stratigraphic Unit
AP8	- disturbed (was disturbed by)	A5 Stratigraphic Modification	A8 Stratigraphic Unit
AP9	- took matter from (provided matter to)	A4 Stratigraphic Genesis	S10 Material Substantial
<u>AP11</u>	has physical relation (is physical relation of)	A8 Stratigraphic Unit	A8 Stratigraphic Unit
AP11.1		AP11 has physical relation (is	
AP11.1	has type		E55 Type
		physical relation of)	
07	confined (was confined by)	S20 Rigid Physical Feature	S10 Material Substantial
<u>AP12</u>	- confines (is confined by)	A3 Stratigraphic Interface	A2 Stratigraphic Volume Unit
<u>AP13</u>	has stratigraphic relation (is stratigraphic relation	A5 Stratigraphic Modification	A5 Stratigraphic Modification
	of)		
AP13.2	justified by (is justification of)	AP13.1 has stratigraphic	AP11.1 has physical relation
<u>m 15.2</u>	Justified by (is justified for or)	relation	741 11.1 has physical relation
A D15	·	A8 Stratigraphic Unit	C10 Material Calendary
<u>AP15</u>	is or contains remains of (is or has remains	A8 Stratigraphic Unit	S10 Material Substantial
	contained in)		
P140	assigned attribute to (was attributed by)	E13 Attribute assignment	E1 CRM Entity
AP16	 assigned attribute to (was attributed by) 	A6 Group Declaration Event	E18 Physical Thing
08	- observed (was observed by)	S4 Observation	S15 Observable Entity
AP3	 - investigated (was investigated by) 	A9 Archaeological Excavation	E27 Site
AP6	intended to approximate (was approximate)	A1 Excavation Processing Unit	A3 Stratigraphic Interface
AP18	is embedding of (is embedded)	A7 Embedding	E18 Physical Thing
AP19	is embedding in (contains embedding)	A7 Embedding	A2 Stratigraphic Volume Unit
<u>AP21</u>	contains (is contained in)	A2 Stratigraphic Volume Unit	E18 Physical Thing
P173	starts before or with the end of (ends after or with	E2 Temporal Entity	E2 Temporal Entity
	the start of)		
AP27i	- is met in time by (meets in time with)	E2 Temporal Entity	E2 Temporal Entity
P174	- starts before the end of (ends after the start of)	E2 Temporal Entity	E2 Temporal Entity
AP26i	is overlapped in	E2 Temporal Entity	E2 Temporal Entity
	time by (overlaps in time with)		
P184	ends before or with the end of (ends with or	E2 Temporal Entity	E2 Temporal Entity
1101	after the end of)	<u>BB</u> Temporal Enarg	<u>DD</u> Temporal Enary
AP22	is equal in time to	E2 Tomporal Entity	E2 Town and Entity
		E2 Temporal Entity	E2 Temporal Entity
AP23	finishes (is finished by)	E2 Temporal Entity	E2 Temporal Entity
AP23i	is finished by (finishes)	E2 Temporal Entity	E2 Temporal Entity
P185	ends before the end of (ends after the	E2 Temporal Entity	E2 Temporal Entity
	end of)		
AP24	starts (is started by)	E2 Temporal Entity	E2 Temporal Entity
AP25	occurs during (includes)	E2 Temporal Entity	E2 Temporal Entity
AP26	overlaps in time with (is overlapped	E2 Temporal Entity	E2 Temporal Entity
	in time by)	F	
P182	ends before or with the start of (starts	E2 Temporal Entity	E2 Temporal Entity
1102	after or with the end of)	122 Temporal Entity	<u>E2</u> Temporal Entity
A D 2 7		E2 Tomporal Entity	E2 Town and Entity
<u>AP27</u>	meets in time with (is met in time by)	E2 Temporal Entity	E2 Temporal Entity
P175	starts before or with the start of (starts after	E2 Temporal Entity	<u>E2</u> Temporal Entity
	or with the start of)		
AP22	is equal in time to	<u>E2</u> Temporal Entity	<u>E2</u> Temporal Entity
<u>AP24</u>	starts (is started by)	<u>E2</u> Temporal Entity	<u>E2</u> Temporal Entity
AP24i	is start by (starts)	<u>E2</u> Temporal Entity	<u>E2</u> Temporal Entity
P176	starts before the start of (starts after the	E2 Temporal Entity	E2 Temporal Entity
	start of)	<u> </u>	<u>==</u>
<u>AP23</u>	finishes (is finished by)	<u>E2</u> Temporal Entity	<u>E2</u> Temporal Entity
<u>AP25i</u>	includes (occurs during)	<u>E2</u> Temporal Entity	E2 Temporal Entity
<u>AP26</u>	overlaps in time with (is overlapped	<u>E2</u> Temporal Entity	<u>E2</u> Temporal Entity
	in time by)		
P182	ends before or with the start of (starts	<u>E2</u> Temporal Entity	<u>E2</u> Temporal Entity
	after or with the end of)		
P183	ends before the start of (starts after	E2 Temporal Entity	E2 Temporal Entity
	the end of)		
<u>AP28</u>	occurs before (occurs after)	E2 Temporal Entity	E2 Temporal Entity
<u>AP29</u>	appears in	E55 Type	E4 Period
<u>AP30</u>	- restricted to	E55 Type	E4 Period
<u>AP31</u>	- typical for	E55 Type	E4 Period
<u>AP32</u>	discarded into (was discarded by)	A1 Excavation Processing Unit	S11 Amount of Matter

List of external properties used in CRMarchaeo

Property identifier	Property name	Model	Version
Р9	consists of	CRMbase	7.1.2
P108	has produced (was produced by)	CRMbase	7.1.2
Р93	took out of existence (was taken out of existence by)	CRMbase	7.1.2
P173	starts before or with the end of (ends after or with the start of)	CRMbase	7.1.2
P182	ends before or with the start of (starts after or with the end of)	CRMbase	7.1.2
P183	ends before the start of (starts after the end of)	CRMbase	7.1.2
P184	ends before or with the end of (ends with or after the end of)	CRMbase	7.1.2
P185	ends before the end of (ends after the end of)	CRMbase	7.1.2
01	diminished (was diminished by)	CRMsci	2.0
07	confined	CRMsci	2.0
08	observed (was observed by)	CRMsci	2.0
017	generated (was generated by)	CRMsci	2.0
018	altered (was altered by)	CRMsci	2.0
019	has found object	CRMsci	2.0

Table 4: List of external properties grouped by model and ordered by model and then by property identifier.

Graphical overview

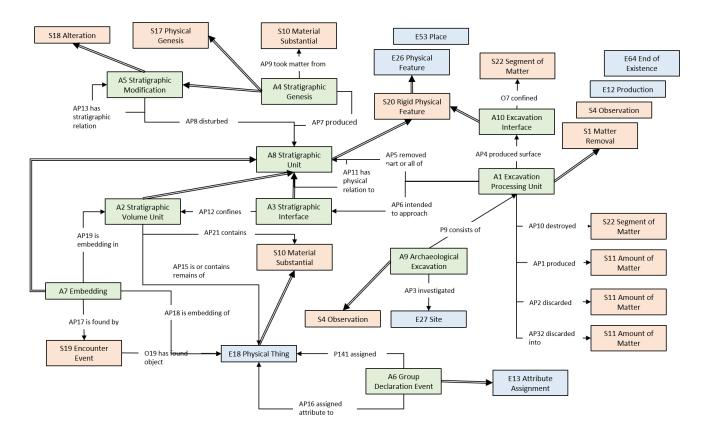
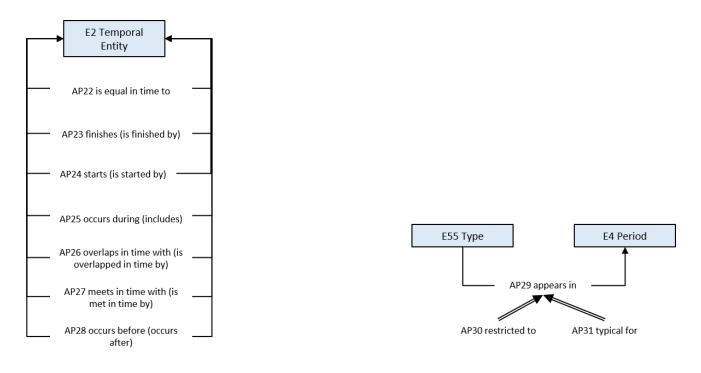
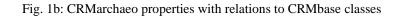


Fig. 1a: CRMarchaeo classes and properties with relations to CRMbase and CRMsci classes



Types and period



Allen relation	Illustration	Interpretation	CRMarchaeo property
			(invers in parenthesis)
equal	AB	A is equal in time to B	AP22 is equal in time to
finishes	AB	A finishes B B is finished by A	AP23 finishes (is finished by)
starts	AB	A starts B B is started by A	AP24 starts (is started by)
during (contains)	B	A occurs during B B includes A	AP25 occurs during (includes)
overlaps	AB	A overlaps in time with B B is overlapped in time by A	AP26 overlaps in time with (is overlapped in time by)
meets	AB	A meets in time with B B is met in time by A	AP27 meets in time with (is met in time by)
precedes	АВ	A occurs before B B occurs after A	AP28 occurs before (occurs after)

Fig. 1c: The original Allen operators (Allen, 1983) and the corresponding CRMarchaeo properties

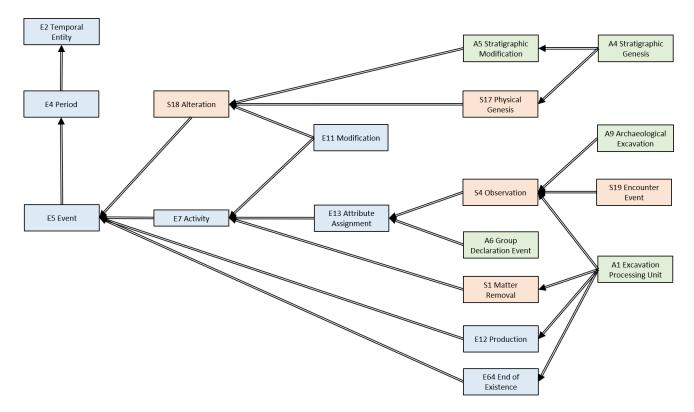


Fig. 2: CRMarchaeo, temporal entities

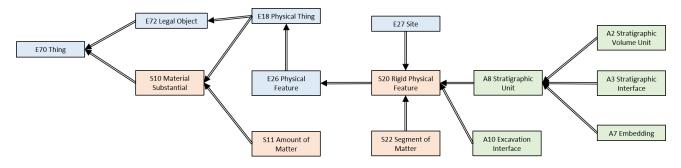


Fig. 3: Things in CRMarchaeo

Class and property usage examples

The following examples are taken from the English Heritage Recording Manual (Harris, 1989) and try to illustrate the use of classes and properties of CRMarchaeo to represent the entities and relations of documentation praxis in relation to the Harris Matrix.

The stratigraphic sequence explains how the site was formed. For this example, we'll work backwards and explain how the site was formed to make determining the stratigraphic sequence easier. Focussing near the top of Figure 4, the post-hole [3] was dug and the post inserted, the hole was packed (18). Eventually the post rotted away, leaving a post-pipe [19], into which later material accumulated (2) –see Figure 4a below.

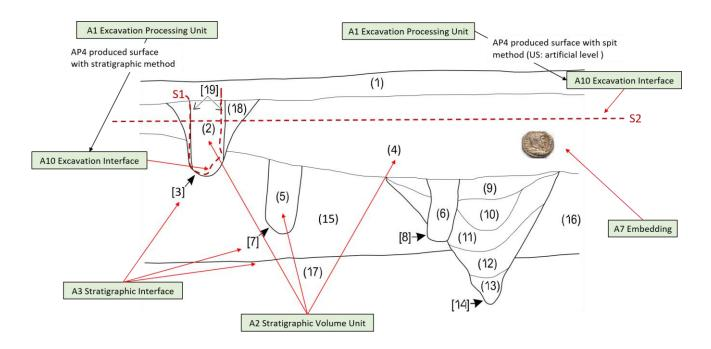


Figure 4a: Section drawing with A3 Stratigraphic Interfaces in square brackets [], A2 Stratigraphic Volume Unit in round brackets (), the surfaces S1 and S2 created through A1 Excavation Processing Units using different methodologies and an A7 Embedding of a coin.




Figure 4b: A Harris Matrix showing a chronological interpretation for the section drawing in figure 4a. (*Historic England Excavation Recording Manual*, 2018)

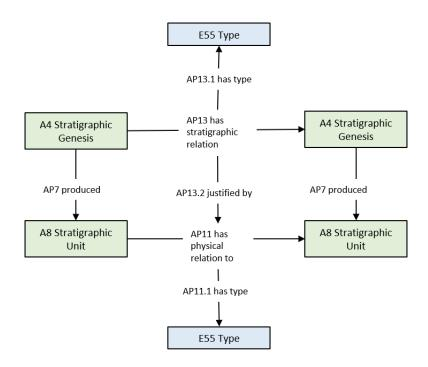


Figure 5: CRMarchaeo conceptualisation to represent stratigraphic relationships contained in Harris Matrix, being justified by physical relationships.

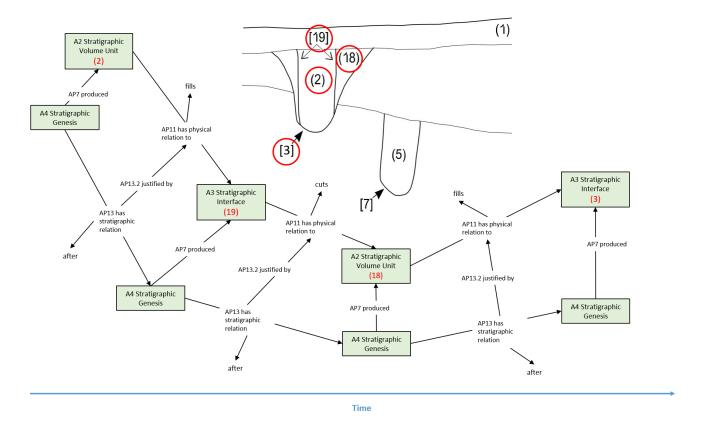


Figure 6: CRMarchaeo representation of a part (post-hole [3]) of the Harris Matrix for the section drawing (Figure 4a, and 4b)

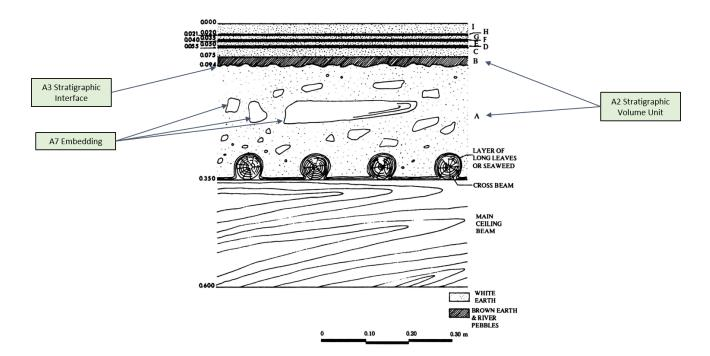


Figure 7: CRMarchaeo example of A2, A3 and A7 classes (Shaw, 1977; illustration 1), (Michailidou, 2001; figure 24)

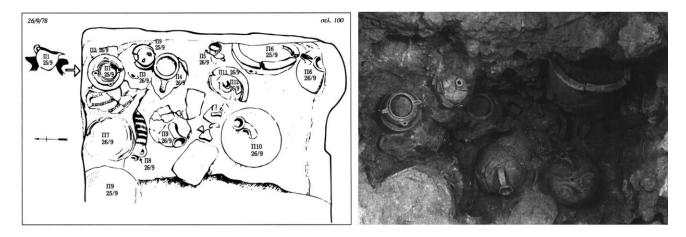


Figure 8: CRMarchaeo example where to use the class A7 Embedding (Michailidou, 2001; figures 55, 59). Western House, Room 6. Encounter of large pottery vessels embedded in the deposits of the room, during its excavation




Figure 9: CRMarchaeo example of A4 and A8 classes (Doumas, 2015; figure 1.24)

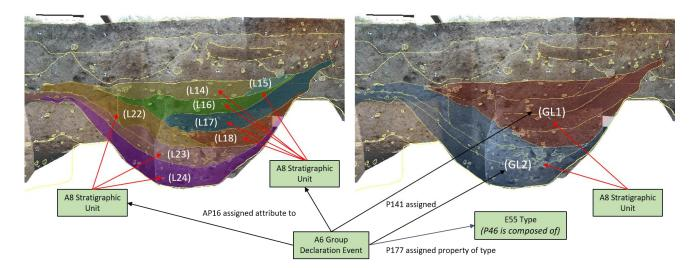


Figure 10: CRMarchaeo example of stratigraphic grouping process using the A6 class. Individual stratigraphic layers (A8) forming the fill of a neolithic ditch (Trenches 6 and 21 at the archaeological site of Paliambela Kolindros) are grouped into larger stratigraphic entities or fill episodes (A8).

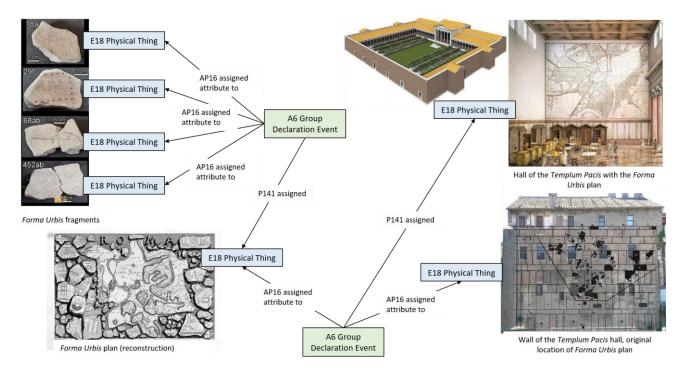


Figure 11: This figure shows the use of the A6 Group Declaration class and the related properties (AP16, P141) to document the reconstruction process of the original shape and location of the Forma Urbis Romae (<u>https://formaurbis.stanford.edu/docs/FURmap.html</u>) starting from the marble fragments of it found by scholars since the 16th century in different parts of the city. The figure shows how the AP16 property is used to assign the various fragments found by scholars (E18) to a single group of objects (A6) which in the past made up the original Forma Urbis (P141 \rightarrow E18). The same mechanism can be used to assign (AP16) the ancient Forma Urbis (E18) and the wall that originally housed it (E18) to the group (A6) of objects that in the past constituted the single structure of the Templum Pacis ancient building (E18).

CRMarchaeo Class Declarations

The classes are comprehensively declared in this section using the following format:

- Class names are presented as headings in bold face, preceded by the class's unique identifier;
- The line "Subclass of:" declares the superclass of the class from which it inherits properties;
- The line "Superclass of:" is a cross-reference to the subclasses of this class;
- The line "Scope note:" contains the textual definition of the concept the class represents;
- The line "Examples:" contains a bulleted list of examples of instances of this class.
- The line "In first-order logic:" expresses the formal constraints of the class in terms of logical axioms in a First-Order Logic notation.
- The line "Properties:" declares the list of the class's properties;
- Each property is represented by its unique identifier, its forward name and the range class that it links to, separated by colons;
- Inherited properties are not represented;
- Properties of properties, if they exist, are provided indented and in parentheses beneath their respective domain property.

A1 Excavation Processing Unit

Subclass of:

S1 Matter Removal
S4 Observation
E12 Production
E64 End of Existence

Scope Note:

This class comprises activities of excavating in the sense of archaeology, which are documented as a coherent set of actions of progressively recording and removing matter from a pre-specified location under specific rules. Typically, an instance of A1 Excavation Processing Unit would be terminated if significant discontinuities of substance or finds come to light, or if the activity is interrupted due to external factors, such as end of a working day. In other cases, the termination would be based on predefined physical specifications, such as the boundaries of a maximal volume of matter to be excavated in one unit of excavation.

Depending on the methodology, an instance of A1 Excavation Processing Unit may intend to remove matter only within the boundaries of a particular stratigraphic unit, or it may follow a pre-declared spatial extent such as a trench. It may only uncover, clean or expose a structure or parts of it.

The process of excavation results in the production of a set of recorded (documentation) data that should be sufficient to provide researchers enough information regarding the consistency and spatial distribution of the excavated Segment of Matter and things and features embedded in it. Some parts or all of the removed physical material (instances of S11 Amount of Matter) may be dispersed, whereas others may be kept in custody in the form of finds or samples, while others (such as parts of walls) may be left at the place of their discovery. The data produced by an instance of A1 Excavation Processing Unit should pertain to the material state of matter at excavation time only and should be clearly distinguished from subsequent interpretation about the causes for this state of matter.

The current class A1 Excavation Processing Unit is somewhat overloaded and may be split into two subclasses, one for the intellectual process and one for the physical process. This is left for a future refinement of the model.

Examples:

- The activity taking place on 21.9.2007 between 12:00 and 13:00 that excavated the Stratigraphic Volume Unit "(2)" of Figure 4 and created the surface "S1"
- The activity that excavated the first 20 cm of a spit excavation on 21.7.2007 created the surface "S2" in Figure 4.

In First Order Logic:

$A1(x) \Rightarrow S1(x)$
$A1(x) \Rightarrow S4(x)$
$A1(x) \Rightarrow E12(x)$
$A1(x) \Rightarrow E64(x)$

Properties:

<u>AP1</u> produced (was produced by): S11 Amount of Matter <u>AP2</u> discarded (was discarded by): S11 Amount of Matter <u>AP4</u> produced surface (was surface produced by): <u>A10</u> Excavation Interface <u>AP5</u> removed part or all of (was partially or totally removed by): <u>A8</u> Stratigraphic Unit <u>AP6</u> intended to approximate (was approximated by): <u>A3</u> Stratigraphic Interface <u>AP10</u> destroyed (was destroyed by): S22 Segment of Matter <u>AP32</u> discarded into (was discarded by): S11 Amount of Matter

. la ! a . / a l

A2 Stratigraphic volume Unit	
Subclass of:	
	<u>A8</u> Stratigraphic Unit
Scope Note:	This class comprises instances of A8 Stratigraphic Unit which are connected portions of terrain or other solid structures on, in, or under the surface of earth or seafloor exhibiting some homogeneity of structure or substance and which are completely bounded by surfaces or discontinuities in substance or structure with respect to other portions of the terrain or surfaces of objects or finds.
	Normally at least one of the surfaces, i.e. instances of A3 Stratigraphic Interface (such as the lower one), from the genesis event of the A2 Stratigraphic Volume Unit will remain during its existence.
	An instance of A2 Stratigraphic Volume Unit may contain physical objects.
Examples:	 the stratigraphic deposit unit number "(2)" of Figure 6 representing the filling of post hole "[3]" thick layer "A", consisting of grey soil and small tuff stones [One of the principal successive layers making up a collapsed part of the roof of the West House, which was found in a horizontal position on the first floor during the excavation of Room 3 –see Figure 7] (Michailidou, 2021) thinner layer "B", consisting of brownish red soil and marine pebbles [One of the principal successive layers making up a collapsed part of the roof of the West House, which was found in a horizontal position on the first floor during the excavation of Room 3 –see Figure 7] (Michailidou, 2021)
In First Order Lo	gic: A8(x) \Rightarrow A2(x)
Properties:	AP21 contains (is contained in): E18 Physical Thing
A3 Stratigraph	ic Interface
Subclass of:	
	A8 Stratigraphic Unit

Scope Note:

This class comprises instances of A8 Stratigraphic Unit, which are coherent parts of a boundary surface that appear as the result of a stratigraphic genesis event or process. The interface marks the limit of the geometric extent of the effect of a genesis or modification event, and indicates in particular where the effect of this event ended. Each event of creation or destruction of a deposition layer implies the creation of new interfaces. Thus, there are two main types of interfaces: those that are surfaces of strata (that can be directly related to the corresponding stratum via the AP12 confines property), and those that are only surfaces, formed by the removal or destruction of existing stratifications.

Examples:

- the Stratigraphic Interface number "[19]" confining the Stratigraphic Volume Unit number "(2)" . in Figure 6
- the stratigraphic interface separating layers "A" and "B", in Figure 7 (Michailidou, 2021)

In First Order Logic:

 $A3(x) \Rightarrow A8(x)$

Properties:

AP12 confines (is confined by): A2 Stratigraphic Volume Unit

A4 Stratigraphic Genesis

Subclass of:	
	S17 Physical Genesis
	A5 Stratigraphic Modification
Scope Note:	
	This class comprises activities or processes that have produced homogeneous, distinguishable units of stratification that are in a relatively stable form from the time of their genesis until they are observed. Such processes may be the aggregation of cycles of erosion/destruction, deposit/accumulation, or transformation/modification occurring on a particular site throughout a particular period of time. These processes are usually not only due to natural forces (i.e., climate, the impact of flora and fauna, other natural events), but also to human activities, in particular excavation and construction. An event of stratification genesis typically produces two main forms of stratification units, both a deposit and an interface.
Examples:	
-	 the production of the stratigraphic interface "[3]" by the cut in the pre-existing strata of the posthole –see Figure 6
	• the production of the stratigraphic unit volume "(18)" via the filling of the posthole with detritus or some other matter –see Figure 6
	 the creation of the one-meter-thick level of pumice caused by the Minoan eruption of Thera and consisting of five distinct layers, which covers the ruins at the excavation Akrotiri, Thera –see Figure 9 (Doumas et al., 2015)
	 the creation of the 8-10-metre-thick level of successive layers volcanic ash deposed on top of the one-meter-thick level of pumice, which covers the ruins at the excavation Akrotiri, Thera—see Figure 9 (Doumas et al., 2015)
	 the production of the deposits L14-L18 and L22-L24 by at least seven (7) distinct fill episodes of a neolithic ditch, observed at the northern section of Trenches 6 and 21, at the site Paliambela, Kolindros-see Figure 10
In First Order I	Logic:
	$A4(x) \Rightarrow S17(x)$ $A4(x) \Rightarrow A5(x)$
Properties:	
1	<u>AP7</u> produced (was produced by): <u>A8</u> Stratigraphic Unit <u>AP9</u> took matter from (provided matter to): S10 Material Substantial
A5 Stratigrap	phic Modification
Subclass of:	
	S18 Alteration
Scope Note:	
	This class comprises activities or processes resulting in the modification of Stratigraphic Units after their genesis through instances of A4 Stratigraphic Genesis Event.
Examples:	
	 the event that eroded the number "(1)" Stratigraphic Volume Unit in Figure 4 and diminished it to its actual size
	• the creation of many burrows, of about 7 cm in diameter on average, due to rodents, lizards and insects disturbing otherwise intact layers, that were uncovered during the excavation at Eagle Cave, Texas (Larsen, 2015)

the deformation of the saturated soil at the Dutton Paleo-Indian site, Colorado
[The deformation was caused by involutions (flame-structures) due to aquaturbations] (Wood and
Johnson, 1978)

In First Order Logic:

 $A5(x) \Rightarrow S18(x)$

Properties:

<u>AP8</u> disturbed (was disturbed by): <u>A8</u> Stratigraphic Unit <u>AP13</u> has stratigraphic relation (is stratigraphic relation of): <u>A5</u> Stratigraphic Modification

A6 Group Declaration Event

Subclass of:

E13 Attribute Assignment

Scope Note:

This class comprises interpretive activities that lead to the recognition two or more instances of Stratigraphic Units (A8) or other Physical Thing (E18) that simultaneously exist at the time of this activity or at the time of an archaeological observation this activity refers to as source and that are attributed to be the remains of one complete instance of Physical Thing (E18) that had existed at a time of reference in the past. Instances of this class could be, for example: two stratigraphic units (with no evident contact) cut through by a ditch having been segments of the same original stratigraphic unit, two or more surviving parts of a structure having been segments of the same wall (B5), a number of postholes being the indication of a past wooden house or a number of potsherds being segments of the same original artefact.

Examples:

- declaring post holes "[7]" and "[8]" in Figure 4 to be part of one building
- grouping individual deposits forming the fill of the neolithic ditch (L14-18 and L22-24) in Trenches 6 and 21 at the archaeological site of Paliambela, Kolindros into larger stratigraphic entities or fill episodes –see Figure 10

In First Order Logic:

 $A6(x) \Rightarrow E13(x)$

Properties:

AP16 assigned attribute to (was attributed by): E18 Physical Thing

A7 Embedding

Subclass of:

A8 Stratigraphic Unit

Scope Note:

This class comprises instances of A8 Stratigraphic Unit partially or completely embedding one or more instances of E20 Physical Thing and at a particular position with relative stability in one or more instances of A2 Stratigraphic Volume Units. Normally, an embedding is expected to have been stable from the time of generation of the first instance of A2 Stratigraphic Volume Unit that surrounds it. However, it may also be due to later intrusion. As an empirical fact, the expert may only be able to decide that a particular embedding is not recent, i.e. has been persisting for longer than the activity that encountered it. This class can be used to document the fact of embedding generally with respect to the surrounding matter or, more specifically, with respect to a more precise position within this matter.

Examples:

 the pottery vessels embedded within the deposit on the ground floor of the West House at Akrotiri, Thera

[The pottery vessels were discovered during the excavation process of Room 6 of the West House at Akrotiri –see Figure 8] (Michailidou, 2001)

 San Galgano's sword embedded at the Hermitage of Monte Siepi [He retired around 1170 to live as a hermit. As a symbol of peace, he embedded his sword in a stone, which can still be seen today] (Wikipedia, 2023)

In First Order Logic:

 $A7(x) \Rightarrow A8(x)$

Properties:

<u>AP17</u> is found by (found): S19 Encounter Event <u>AP18</u> is embedding of (is embedded): E18 Physical Thing <u>AP19</u> is embedding in (contains embedding): <u>A2</u> Stratigraphic Volume Unit

A8 Stratigraphic Unit

Subclass of:

S20 Rigid Physical Feature

Superclass of:

<u>A7</u> Embedding <u>A2</u> Stratigraphic Volume Unit <u>A3</u> Stratigraphic Interface

Scope Note:

This class comprises instances of S20 Rigid Physical Features which appear as the result of a stratigraphic genesis event or process. The form of an instance of A8 Stratigraphic Unit should be of a kind that can be attributed to a single genesis event or process and has the potential to be observed. One genesis event may have created more than one SU. An instance of A8 Stratigraphic Unit is regarded to exist as long as a part of its matter is still in place with respect to a surrounding reference space, such that its spatial features can be associated with effects of the genesis process of interest.

This also implies that a certain degree of coherent ("conformal") deformation is tolerable within its time-span of existence. Therefore, the place an instance of A8 Stratigraphic Unit occupies can be uniquely identified with respect to the surrounding reference space of archaeological interest

Examples:

- post holes "[7]" and "[8]" (A3) in Figure 4
- the one-meter-thick level of pumice caused by the Minoan eruption of Thera, which consists of five distinct layers and covers the ruins at the excavation Akrotiri, Thera –see Figure 9 (Doumas et al., 2015)

In First Order Logic:

 $A8(x) \Rightarrow S20(x)$

Properties:

<u>AP11</u> has physical relation (is physical relation of): <u>A8</u> Stratigraphic Unit <u>AP15</u> is or contains remains of (is or has remains contained in): S10 Material Substantial

A9 Archaeological Excavation

Subclass of:

S4 Observation

Scope Note:

This class describes the general concept of archaeological excavation intended as a coordinated set of activities performed on an area considered as part of a broader topographical, rural, urban, or monumental context. An archaeological excavation is usually under the responsibility of a coordinator, officially designated, which is legally and scientifically responsible for all the activities carried out within each instance of A1 Excavation Processing Unit and is also responsible for the documentation of the whole process.

Examples:

 excavating the West House found at the archaeological site of Akrotiri, Thera, between 1967 and 1973, led by the archaeologist Sp. Marinatos (Michailidou, 2001)

In First Order Logic:

 $A9(x) \Rightarrow S4(x)$

Properties:

AP3 investigated (was investigated by): E27 Site

A10 Excavation Interface

Subclass of:

S20 Rigid Physical Feature E25 Human Made Feature

Scope Note:

This class comprises instances of S20 Rigid Physical Feature that constitutes a surface produced through one or several instances of A1 Excavation Processing Unit. Instances are often documented through drawing and/or measured by technical means such as photography, tachymetry or laser scanning. Using a planar excavation methodology this is typically the surface of a planum or the surface of a profile. Using a stratigraphic excavation methodology, the instance of A10 Excavation Interface would have the intention to approximate an instance of A3 Stratigraphic Interface. The drawing and measurement of profiles is also common practice when a stratigraphic excavation methodology is used.

Examples:

- the Excavation Interface Planum 6 of square I22 in Area F-I, documented in the field drawing "Planum 6 F-I i22", created in Fall 1982 (Bietak, 1996)
- the Excavation Interface Eastern profile of square I22 in Area F-I, documented in field drawing "Ostprofil F-I i22", confining the excavation square I22 to the East (Hiebel, Aspöck and Kucera, 2017)

In First Order Logic:

 $A10(x) \Rightarrow S20(x)$

CRMarchaeo Property Declarations

The properties are comprehensively declared in this section using the following format:

- Property names are presented as headings in bold face, preceded by unique property identifiers;
- The line "Domain:" declares the class for which the property is defined;
- The line "Range:" declares the class to which the property points, or that provides the values for the property;
- The line "Superproperty of:" is a cross-reference to any subproperties the property may have;
- The line "Scope note:" contains the textual definition of the concept the property represents;
- The line "Examples:" contains a bulleted list of examples of instances of this property.
- The line "In first-order logic:" expresses the formal constraints of the property in terms of logical axioms in a first-order logic notation.

AP1 produced (was produced by)

Domain:	A1 Excavation Processing Unit
Range:	S11 Amount of Matter
Subproperty of:	S2 Sample Taking. O2 removed (was removed by): S13 Sample
Quantification:	one to many (0,n:0,1)
Scope note:	This property identifies the S11 Amount of Matter, e.g. a basket, that is preserved (part or total of) from an instance of A1 Excavation Processing Unit for further examination or evidence keeping.
Examples:	• The excavation of the posthole (A1) <i>produced</i> an amount of black turf with wood inclusions (S11).
In First Order Lo	-
	$AP1(x,y) \Rightarrow A1(x)$ $AP1(x,y) \Rightarrow S11(y)$
	$AP1(x,y) \Rightarrow O2(x,y)$
AP2 discarded	I (was discarded by)
Domain:	A1 Excavation Processing Unit
Range:	S11 Amount of Matter
Subproperty of:	S2 Sample Taking. O2 removed (was removed by): S13 Sample
Quantification:	
	one to many (0,n:0,1)
Scope note:	This property identifies an instance of S11 Amount of Matter discarded (e.g. onto a heap) by an instance of A1 Excavation Processing Unit.
Examples:	
	• The stratum of ash, pumice and other volcanic material removed (S11) <i>was discarded by</i> the excavation of Villa of the Mysteries in Pompeii, Italy (A1). (Maiuri, 1931)
In First Order Lo	-
	$AP2(x,y) \Rightarrow A1(x)$ $AP2(x,y) \Rightarrow S11(y)$
	$AP2(x,y) \Rightarrow S11(y)$ $AP2(x,y) \Rightarrow O2(x,y)$
_	ted (was investigated by)
Domain:	

<u>A9</u> Archaeological Excavation

Range:	E27 Site
Subproperty of:	S4 Observation. O8 observed (was observed by): S15 Observable Entity
Quantification:	one to many (0,n:0,1)
Scope note:	This property identifies the 3D excavated volume instance of E27 Site, i.e., a three- dimensional volume, that was actually investigated during an A9 Archaeological Excavation.
Examples:	• The 1938 archaeological excavation, carried out by Pietro Romanelli (A9), <i>investigated</i> the archaeological site of the ancient Etruscan city of Tarquinia (E27). (Romanelli, 1940)
In First Order Lo	ogic:
	$AP3(x,y) \Rightarrow A9(x)$
	$AP3(x,y) \Rightarrow E27(y)$ $AP3(x,y) \Rightarrow O8(x,y)$
	$\operatorname{Ai} \mathcal{G}(\mathbf{x}, \mathbf{y}) \to \operatorname{GO}(\mathbf{x}, \mathbf{y})$
AP4 produced	surface (was surface produced by)
Domain:	A1 Excavation Processing Unit
Range:	A10 Excavation Interface
Subproperty of:	E12 Production. P108 has produced (was produced by): E24 Human-Made Thing
Quantification:	one to many (0,n:0,1)
Scope note:	
	This property identifies the instance of A10 Excavation Interface that constitutes the new surface produced during an instance of A1 Excavation Processing Unit in the excavated area. Frequently this surface or parts of it are documented through drawing and/or measured by technical means such as photography, tachymetry or laser scanning.
Examples:	• The excavation of the south trench in 1949 (A1) <i>produced surface</i> the confinement of the south part of the archaeological site of Sybaris, Italy (A10). (Guzzo, 2014)
In First Order Lo	ogic:
	$AP4(x,y) \Rightarrow A1(x)$
	$AP4(x,y) \Rightarrow A10 (y)$ $AP4(x,y) \Rightarrow O2(x,y)$
	$AP4(x,y) \Rightarrow O2(x,y)$ $AP4(x,y) \Rightarrow P108(x,y)$

AP5 removed part or all of (was partially or totally removed by)

Domain:

<u>A1</u> Excavation Processing Unit

Range:	A8 Stratigraphic Unit
Subproperty of:	S1 Matter Removal. O1 diminished (was diminished by): S10 Matter Substantial
Quantification:	one to many (0,n:0,1)
Scope note:	This property identifies the instance of A8 Stratigraphic Unit that was cut during an A1 Excavation Processing Unit.
Examples:	• The spit excavation producing the surface "S2" (A1) <i>removed part or all of</i> the structures and infill marked "2", "3", "4", "18", and "19", (A8) in Figure 4a.
In First Order Lo	gic: $AP5(x,y) \Rightarrow A1(x)$ $AP5(x,y) \Rightarrow A8(y)$ $AP5(x,y) \Rightarrow O2(x,y)$
AP6 intended	to approximate (was approximated by)
Domain:	<u>A1</u> Excavation Processing Unit
Range:	<u>A3</u> Stratigraphic Interface
Subproperty of:	S4 Observation. O8 observed (was observed by): S15 Observable Entity
Quantification:	one to many (0,n:0,1)
Scope note:	This property identifies the A3 Stratigraphic Interface that was intended to approximate during an A1 Excavation Processing Unit. This property should be assigned when a stratigraphic excavation methodology is used. It enables the linkage of the surface produced by an A1 Excavation Processing Unit and an A3 Stratigraphic Interface.
Examples:	 The excavation at ancient Akrotiri (A1) <i>intended to approximate</i> the various interfaces witnessing the sequences of the Minoan eruption of Thera (A3), see Figure 9. The excavation (A1) of the neolithic ditch at Trenches 6 and 21 at Paliambela, Kolindros, <i>intended to approximate</i> the various interfaces witnessing the sequence of the ditch's fill episodes (A3), see Figure 9.
In First Order Lo	gic: $AP6(x,y) \Rightarrow A1(x)$ $AP6(x,y) \Rightarrow A3(y)$ $AP6(x,y) \Rightarrow O8(x,y)$

AP7 produced (was produced by)

Domain:	<u>A4</u> Stratigraphic Genesis
Range:	<u>A8</u> Stratigraphic Unit
Subproperty of:	S17 Physical Genesis. O17 generated (was generated by): E18 Physical Thing
Quantification:	one to many (0,n:0,1)
Scope note:	This property identifies the instance of A8 Stratigraphic Unit that was produced during an instance of A4 Stratigraphic Genesis Event.
Examples:	 The one-meter-thick level of pumice covering the ruins at Akrotiri, Thera, (A8) <i>was produced by</i> the Minoan eruption of Thera –see Figure 9. (Doumas et al., 2015) The 8-10-metre-thick level of successive layers volcanic ash deposed on top of the one-meter-thick level of pumice covering the ruins at Akrotiri, Thera, <i>was produced by</i> the Minoan eruption of Thera –see Figure 9. (Doumas et al., 2015)
In First Order Lo	egic: $AP7(x,y) \Rightarrow A4(x)$ $AP7(x,y) \Rightarrow A8(y)$ $AP7(x,y) \Rightarrow O17(y)$
AP8 disturbed	(was disturbed by)
Domain:	A5 Stratigraphic Modification
	<u>119</u> Strutgruphie insumention
Range:	<u>A8</u> Stratigraphic Unit
Range: Subproperty of:	
-	<u>A8</u> Stratigraphic Unit
Subproperty of:	<u>A8</u> Stratigraphic Unit S18 Alteration. O18 altered (was altered by): E18 Physical Thing
Subproperty of: Quantification:	<u>A8</u> Stratigraphic Unit S18 Alteration. O18 altered (was altered by): E18 Physical Thing one to many (0,n:0,1) This property identifies an A8 Stratigraphic Unit that was disturbed through an A5 Stratigraphic

AP9 took matter from (provided matter to) Domain: A4 Stratigraphic Genesis Range: S10 Material Substantial Subproperty of: S18 Alteration. O18 altered (was altered by): E18 Physical Thing Quantification: one to many (0,n:0,1)Scope note: This property associates an instance of A4 Stratigraphic Genesis with an instance of S10 Material Substantial, from which matter was incorporated in the instance of A8 Stratigraphic Unit produced by this genesis. The instance of A8 Stratigraphic Unit produced by an instance of A4 Stratigraphic Genesis can be documented by using the property AP7 produced (was produced by) and should be distinct from the instance of S10 Material Substantial from which matter was taken. The latter instance will be modified or cease to exist due to this genesis process. Examples: The formation of two slab deposit layers on the ground floor of Room 5 of the West House in ancient Akrotiri (A4) took matter from the slabs of the collapsed upper storey's paved floor. (Michailidou, 2001) In First Order Logic: $AP9(x,y) \Rightarrow A4(x)$ $AP9(x,y) \Rightarrow S10(y)$ $AP9(x,y) \Rightarrow O18(x,y)$ AP10 destroyed (was destroyed by) Domain: A1 Excavation Processing Unit Range: S22 Segment of Matter Subproperty of: E64 End of Existence. P93 took out of existence (was taken out of existence by): E77 Persistent Item Quantification: one to many, necessary (1,n:0,1) Scope note: This property identifies the S22 Segment of Matter that was destroyed through an A1 Excavation Processing Unit. The spatial extent of the instance of S22 Segment of Matter is defined by the extent of the spatial 3-dimensional projection of the A1 Excavation Processing Unit. Depending on the granularity of the documented instance of A1 Excavation Processing Unit, different instances of S22 Segment of Matter may be identified by the A10 property. Examples: The complete excavation of Villa of the Mysteries in Pompeii, Italy (A1) destroyed the stratum of . ash, pumice, and other volcanic material (S22). (Maiuri, 1931)

In First Order Logic:

 $\begin{aligned} AP10(x,y) &\Rightarrow A1(x) \\ AP10(x,y) &\Rightarrow S22(y) \\ AP10(x,y) &\Rightarrow P13(x,y) \end{aligned}$

AP11 has physical relation to (is physical relation from)

Domain:	
	<u>A8</u> Stratigraphic Unit
Range:	<u>A8</u> Stratigraphic Unit
Quantification:	many to many (0,n:0,n)
Scope note:	This property identifies the physical relationship between two A8 Stratigraphic Units. The described relationship may be between two adjacent instances of A2 Stratigraphic Volume Unit sharing a common interface (instance of A3 Stratigraphic Interface), between an instance of A2 Stratigraphic Volume Unit and one of its adjacent interfaces, such as human-made cuts or earthquake induced faults, or even between two intersecting interfaces.
	The type of physical relationships found between stratigraphic units in archaeological or geological documentation is documented through the property AP11.1 has type. The type applies to the direction from the domain to the range of the property <i>AP11 has physical relation to (is physically related from).</i> The type of physical relationship typically constitutes strong evidence for the sequence of genesis of the related stratigraphic units, which can be documented by the property <i>AP13 has stratigraphic relation to (is stratigraphically related by).</i> The type may either pertain to a relative topology, such as the one being "under" the other, or to the fine-structure of the interface between them, such as a layer of concrete having filled out earlier micro-cavities in various directions in the interface before solidifying.
Examples:	 The layer of burned remains of the log building in Søndre gate, Trondheim, Norway, (A8) has physical relation to under the foundation of the church of St. Clements (A8). (Norwegian Institute for Cultural Heritage Research, 2018) The floors at B of the building 1 in Çatalhöyük, Turkey (A8) has physical relation to wall C (A8) has type runs up to (E55) [as observed initially] (Hodder, 1999) The wall C of the building 1 in Çatalhöyük, Turkey (A8) has physical relation to the floors at B (A8) has type inserted by cut (E55) [as observed finally] (Hodder, 1999) The wall C of the building 1 in Çatalhöyük, Turkey (A8) has physical relation to wall D (A8) has type abuts on (E55). (Hodder, 1999) The wall D of the building 1 in Çatalhöyük, Turkey (A8) has physical relation to the floors at B (A8) has type on top of (E55). (Hodder, 1999)
In First Order Lo	gic: AP11(x,y) \Rightarrow A8(x) AP11(x,y) \Rightarrow A8 (y) AP11.1 (x,y,z) \Rightarrow [AP11 (x,y) \land E55(z)]
Properties:	AP11.1 has type: E55 Type

AP12 confines (is confined by)

.

Domain:

A3 Stratigraphic Interface

Range:

A2 Stratigraphic Volume Unit

Superproperty of:

S20 Rigid Physical Feature. O7 confined (was confined by): S10 Material Substantial

Scope note:

This property identifies partly or completely the surface (A3 Stratigraphic Interface) of an A2 Stratigraphic Volume Unit. One A3 Stratigraphic Interface may confine two or more A2 Stratigraphic Volume Units.

Examples:

The Stratigraphic Interface "[19]" (A3) confines the Stratigraphic Volume Unit "(2)" (A2) –see Figure 4a, above.

AP13 has stratigraphic relation to (is stratigraphic relation of)

Domain:	
	A5 Stratigraphic Modification
Range:	A5 Stratigraphic Modification
Quantification:	one to many (0,n:0,1)
Scope note:	This property identifies the stratigraphic relation between two A5 Stratigraphic Modification events. This relation may be inferred from the kind of physical relation that exists between the two AP 8 Stratigraphic Units that have been created or modified during the corresponding A5 Stratigraphic Modification events. The type of stratigraphic relationships in archaeological documentation assigned to two A5 Stratigraphic Modification events is documented through the property AP 13.1 has type.
Examples:	 The burning of the log building in Søndre gate, Trondheim, Norway, (A5) <i>has stratigraphic relation to</i> the laying of the foundation for the church of St. Clements (A5) <i>has type</i> earlier (E55). (Norwegian Institute for Cultural Heritage Research, 2018) The production of the floors at B of the building 1 in Çatalhöyük, Turkey (E12) <i>has stratigraphic relation to</i> the production of wall C (E12) <i>has type</i> after (E55). [as observed initially, see AP11] (Hodder, 1999)

- The production of wall C of the building 1 in Çatalhöyük, Turkey (A5) *has stratigraphic relation to* the production of the floors at B (A5) *has type* after (E55). [as observed finally, see AP11] (Hodder,, 1999)
- The production of the wall C of the building 1 in Çatalhöyük, Turkey (A5) *has stratigraphic relation to* the production of wall D (A5) *has type* after (E55). [See AP11] (Hodder, 1999)
- The production of the wall D of the building 1 in Çatalhöyük, Turkey (A5) *has stratigraphic relation to* the production of the floors B' (A5) *has type* after (E55). [See AP11] (Hodder, 1999)

Properties:

AP13.1 has type: E55 Type <u>AP13.2</u> justified by (is justification of): <u>AP11</u> has type (type of physical relation) In First Order Logic:

$$\begin{split} AP13(x,y) &\Rightarrow A5(x) \\ AP13(x,y) &\Rightarrow A5(y) \\ AP13.1(x,y,z) &\Rightarrow [AP13 (x,y) \land E55(z)] \end{split}$$

AP13.2 justified by (is justification of)

Domain:	
	AP13 has stratigraphic relation to
Range:	<u>AP11</u> has physical relation to
Quantification:	many to many (0,n:0,n)
Scope note:	This property identifies the type of physical relation that was used to justify the type of stratigraphic relation assigned to the relation between two A5 Stratigraphic Modification events. Physical relations of "above" or "fills" may justify the stratigraphic relation type "after". Figure 7 gives a graphical representation and Figure 6 shows an example.
Examples:	• {The layer of burned remains of the log building in Søndre gate, Trondheim, Norway, (A8) <i>has physical relation to</i> the foundation of the church of St. Clements (A8) has type under (E55)} (AP13) <i>is justification of</i> {the burning of the log building (A5) <i>has stratigraphic relation (is stratigraphic relation of)</i> the laying of the foundation for the church of St. Clements (A5) has type earlier (E55)} (AP11) (Norwegian Institute for Cultural Heritage Research, 2018)
In First Order Lo	gic: AP13.2(u,v,w,x,y,z) \Rightarrow AP13.1(u,v,w) AP13.2(u,v,w,x,y,z) \Rightarrow AP11.1(x,y,z)
AP15 is or cor	tains remains of (is or has remains contained in)
Domain:	<u>A2</u> Stratigraphic Volume Unit
Range:	S10 Material Substantial
Quantification:	one to many (0,n:0,1)
Scope note:	This property indicates that an instance of A2 Stratigraphic Volume Unit can be the remains of or contain the remains of an instance of S10 Material Substantial.
Examples:	• The posthole "Dilling 2AS34019" (A2) <i>is or contains remains of</i> the rotten bottom part of a pole (S10).
In First Order Lo	gic: $AP15(x,y) \Rightarrow A2(x)$ $AP15(x,y) \Rightarrow S10(y)$

AP16 assigned attribute to (was attributed by)

Domain:	A6 Group Declaration Event
Range:	E18 Physical Thing
Subproperty of:	E13 Attribute Assignment. P140 assigned attribute to (was attributed by): E1 CRM Entity
Quantification:	one to many (0,n:0,1)
Scope note:	This property indicates an instance of E18 Physical Thing that was assigned by an instance of A6 Group Declaration Event as remains of the target of this instance of A6 Group Declaration Event.
Examples:	 declaring post holes "[7]" and "[8]" in Figure 4 to be part of one building (A6) assigned attribute to the post holes [7] and [8] (E18) –see Figure 4a.
In First Order Lo	gic: $AP16(x,y) \Rightarrow A6(x)$ $AP16(x,y) \Rightarrow E18(y)$ $AP16(x,y) \Rightarrow P140(x,y)$
AP17 is found	by (found)
Domain:	<u>A7</u> Embedding
Range:	S19 Encounter Event
Subproperty of:	S4 Observation. O8 observed (was observed by): S15 Observable Entity
Quantification:	one to many (0,n:0,1)
Scope note:	This property associates an instance of S19 Encounter Event with an instance of A7 Embedding that has been found during this event.
Examples:	• The small whetstone with an erratic runic inscription that was embedded in a medieval rubbish dump (A7) <i>is found by</i> the discovery of the whetstone in the early morning in November 2017 in Oslo, Norway (S19). (Norwegian Institute for Cultural Heritage Research, 2017)
In First Order Lo	egic: $AP17(x,y) \Rightarrow A7(x)$ $AP17(x,y) \Rightarrow S19(y)$ $AP17(x,y) \Rightarrow O8(x,y)$

AP18 is embedding of (is embedded)

Domain:	A7 Embedding
Range:	E18 Physical Thing
Subproperty of:	E18 Physical Thing. P46 is composed of (forms part of): E18 Physical Thing
Quantification:	one to many (0,n:0,1)
Scope note:	This property identifies the E18 Physical Thing that is contained in an A7 Embedding.
Examples:	• The embedding of the small whetstone with an erratic runic inscription in a medieval rubbish dump (A7) <i>is embedding of</i> this whetstone, discovered in the early morning in November 2017 in Oslo, Norway (E18). (Norwegian Institute for Cultural Heritage Research, 2017)
In First Order Lo	bgic: $AP18(x,y) \Rightarrow A7(x)$ $AP18(x,y) \Rightarrow E18(y)$ $AP18(x,y) \Rightarrow P44(x,y)$
AP19 is embedding in (contains embedding)	
AI 10 13 CIIIDC	
Domain:	<u>A7</u> Embedding
Domain:	<u>A7</u> Embedding
Domain: Range:	<u>A7</u> Embedding <u>A2</u> Stratigraphic Volume Unit
Domain: Range: Quantification:	 <u>A7</u> Embedding <u>A2</u> Stratigraphic Volume Unit one to many (1,1:0,n) This property identifies the instance of A2 Stratigraphic Volume Unit that contains the A7 Embedding.
Domain: Range: Quantification: Scope note:	 <u>A7</u> Embedding <u>A2</u> Stratigraphic Volume Unit one to many (1,1:0,n) This property identifies the instance of A2 Stratigraphic Volume Unit that contains the A7 Embedding. An Embedding may not extend over more than one instance of A2 Stratigraphic Volume Unit. The embedding of the small whetstone with an erratic runic inscription, discovered in the early morning in November 2017 in Oslo, Norway, in a medieval rubbish dump (A7) <i>is embedding in</i> the medieval rubbish dump "Follo234532" (A2). (Norwegian Institute for Cultural Heritage Research, 2017)
Domain: Range: Quantification: Scope note: Examples: In First Order Lo	 <u>A7</u> Embedding <u>A2</u> Stratigraphic Volume Unit one to many (1,1:0,n) This property identifies the instance of A2 Stratigraphic Volume Unit that contains the A7 Embedding. An Embedding may not extend over more than one instance of A2 Stratigraphic Volume Unit. The embedding of the small whetstone with an erratic runic inscription, discovered in the early morning in November 2017 in Oslo, Norway, in a medieval rubbish dump (A7) <i>is embedding in</i> the medieval rubbish dump "Follo234532" (A2). (Norwegian Institute for Cultural Heritage Research, 2017) projec: AP19(x,y) ⇒ A7(x)

 $\underline{A2}$ Stratigraphic Volume Unit

Range:	
	E18 Physical Thing
Quantification:	one to many (0,n:0,1)
Scope note:	This property associates an E18 Physical Thing that is found within an A2 Stratigraphic Volume Unit with the stratigraphic volume unit. AP21 contains (is contained in) is a shortcut for the more detailed path from E18 Physical Thing through AP18i is embedded, A7 Embedding, AP19 is embedding in, A2 Stratigraphic Volume Unit.
Examples:	 A mediaeval rubbish dump in Oslo, Norway, (A2) <i>contains</i> a whetstone, discovered in the early morning in November 2017 in Oslo, Norway (E18). (Norwegian Institute for Cultural Heritage Research, 2017)
In First Order Lo	gic: $AP21(x,y) \Rightarrow A2(x)$ $AP21(x,y) \Rightarrow E18(y)$
AP22 is equal	in time to
Domain:	E2 Temporal Entity
Range:	E2 Temporal Entity
Subproperty of:	E2 Temporal Entity. P175 starts before or with the start of (starts after or with the start of): E2 Temporal Entity E2 Temporal Entity. P175i starts after or with the start of (starts before or with the start of): E2 Temporal Entity E2 Temporal Entity. P184 ends before or with the end of (ends with or after the end of): E2 Temporal Entity E2 Temporal Entity. P184i ends with or after the end of (ends before or with the end of): E2 Temporal Entity E2 Temporal Entity. P184i ends with or after the end of (ends before or with the end of): E2 Temporal Entity
Quantification:	many to many (0,n:0,n)
Scope note:	This property symmetrically identifies a situation in which the starting point and the ending point for an instance of E2 Temporal Entity is equal to the starting point and the ending point of another instance of E2 Temporal Entity, respectively.
	This property is only necessary if the time span is unknown (otherwise the equivalence can be calculated).
	This property is the same as the "equal" relationship of Allen's temporal logic (Allen, 1983, pp. 832- 843).
	This property is transitive.

Example:

The burning of the Temple of Artemis at Ephesus (E6) is equal in time to the birth of Alexander • the Great E69 [on July 6, 356 BC as reported by Plutarch in Vitae Parallelae, III, 3]. (Plutarch, 1919)

In First Order Logic:

 $AP22(x,y) \Rightarrow E2(x)$ $AP22(x,y) \Rightarrow E2(y)$ $AP22(x,y) \Rightarrow P175(x,y)$ $AP22(x,y) \Rightarrow P175i(x,y)$ $AP22(x,y) \Rightarrow P184(x,y)$ $AP22(x,y) \Rightarrow P184i(x,y)$

I

AP23 finishes	(is finished by)	
AP23 finishes (is finished by)		
Domain:	E2 Temporal Entity	
Range:	E2 Temporal Entity	
Subproperty of:	E2 Temporal Entity.P176i starts after the start of (starts before the start of): E2 Temporal Entity E2 Temporal Entity. P184 ends before or with the end of (ends with or after the end of): E2 Temporal Entity E2 Temporal Entity. P184i ends with or after the end of (ends before or with the end of): E2 Temporal Entity	
Quantification:	many to many (0,n:0,n)	
Scope note:	This property identifies a situation in which the ending point of an instance of E2 Temporal Entity is equal to the ending point of another temporal entity of longer duration. There is no causal relationship implied by this property.	
	This property is only necessary if the time span is unknown (otherwise the relationship can be calculated). This property is the same as the "finishes / finished-by" relationships of Allen's temporal logic (Allen, 1983, pp. 832-843).	
	This property is transitive.	
Example:	• Late Bronze Age (E4) <i>finishes</i> Bronze Age (E4).	
In First Order Lo	gic:	
	$AP23(x,y) \Rightarrow E2(x)$ $AP23(x,y) \Rightarrow E2(y)$ $AP23(x,y) \Rightarrow P76i(x,y)$ $AP23(x,y) \Rightarrow P184(x,y)$ $AP23(x,y) \Rightarrow P184i(x,y)$	
AP24 starts (is started by)		

E2 Temporal Entity

Domain:

Range:	
	E2 Temporal Entity
Subproperty of:	E2 Temporal Entity. P175 starts before or with the start of (starts after or with the start of): E2 Temporal Entity E2 Temporal Entity. P175i starts after or with the start of (starts before or with the start of): E2 Temporal Entity E2 Temporal Entity. P185 ends before the end of (ends after the end of): E2 Temporal Entity
Quantification:	many to many (0,n:0,n)
Scope note:	
scope note.	This property identifies a situation in which the starting point for an instance of E2 Temporal Entity is equal to the starting point of another instance of E2 Temporal Entity of longer duration.
	This property is only necessary if the time span is unknown (otherwise the relationship can be calculated). This property is the same as the "starts / started-by" relationships of Allen's temporal logic (Allen, 1983, pp. 832-843).
	This property is transitive.
Examples:	
Examples.	• Early Bronze Age (E4) <i>starts</i> Bronze Age (E4).
In First Order I a	
In First Order Lo	-
	$AP24(x,y) \Rightarrow E2(x)$
	$AP24(x,y) \Rightarrow E2(y)$
	$AP24(x,y) \Rightarrow P175(x,y)$
	$AP24(x,y) \Rightarrow P175i(x,y)$
	$AP24(x,y) \Rightarrow P185(x,y)$
AP25 occurs o	luring (includes)
Domain:	
Domain	E2 Temporal Entity
Range:	
Range.	E2 Temporal Entity
Subproperty of:	
Subplopenty of	E2 Temporal Entity.P176i starts after the start of (starts before the start of): E2 Temporal Entity E2 Temporal Entity.P185 ends before the end of (ends after the end of): E2 Temporal Entity
Quantification:	many to many (0,n:0,n)
~	
Scope note:	This property identifies the situation in which the entire temporal extent of an instance of E2 Temporal Entity is within the temporal extent of another instance of E2 Temporal Entity that starts before and ends after the included temporal entity.
	This property is only necessary if the time span is unknown (otherwise the relationship can be calculated). This property is the same as the "during / includes" relationships of Allen's temporal logic (Allen, 1983, pp. 832-843).

This property is transitive.

Example:

• Middle Saxon period (E4) *occurs during* Saxon period (E4).

In First Order Logic:

 $\begin{aligned} AP25(x,y) &\Rightarrow E2(x) \\ AP25(x,y) &\Rightarrow E2(y) \\ AP25(x,y) &\Rightarrow P176i(x,y) \\ AP25(x,y) &\Rightarrow P185(x,y) \end{aligned}$

AP26 overlaps in time with (is overlapped in time by)

Domain:	E2 Temporal Entity
Range:	E2 Temporal Entity
Subproperty of:	E2 Temporal Entity.P174i ends after the start of (starts before the end of): E2 Temporal Entity E2 Temporal Entity.P176 starts before the start of (starts after the start of): E2 Temporal Entity E2 Temporal Entity.P185 ends before the end of (ends after the end of): E2 Temporal Entity
Quantification:	many to many (0,n:0,n)
Scope note:	This property identifies a situation in which there is an overlap between the temporal extents of two instances of E2 Temporal Entity.
	It implies a temporal order between the two entities: if A overlaps in time B, then A must start before B, and B must end after A. This property is only necessary if the relevant time spans are unknown (otherwise the relationship can be calculated).
	This property is the same as the "overlaps / overlapped-by" relationships of Allen's temporal logic (Allen, 1983, pp. 832-843).
Examples:	• The Iron Age (E4) <i>overlaps in time with</i> the Roman period (E4).
In First Order Lo	bgic: $AP26(x,y) \Rightarrow E2(x)$ $AP26(x,y) \Rightarrow E2(y)$ $AP26(x,y) \Rightarrow P174i(x,y)$ $AP26(x,y) \Rightarrow P176(x,y)$ $AP26(x,y) \Rightarrow P185(x,y)$
AP27 meets in	time with (is met in time by)
Domain:	E2 Temporal Entity
Range:	E2 Temporal Entity
Subproperty of:	E2 Temporal Entity. P173i ends with or after the start of (starts before or at the end of): E2 Temporal Entity

E2 Temporal Entity. P182 ends before or with the start of (starts after or with the end of): E2 Temporal Entity

Quantification:

many to many (0,n:0,n)

Scope note:

This property identifies a situation in which one instance of E2 Temporal Entity immediately follows another instance of E2 Temporal Entity.

It implies a particular order between the two entities: if A meets in time with B, then A must precede B. This property is only necessary if the relevant time spans are unknown (otherwise the relationship can be calculated).

This property is the same as the "meets / met-by" relationships of Allen's temporal logic (Allen, 1983, pp. 832-843).

Example:

Early Saxon Period (E4) meets in time with Middle Saxon Period (E4).

In First Order Logic:

 $AP27(x,y) \Rightarrow E2(x)$ $AP27(x,y) \Rightarrow E2(y)$ $AP27(x,y) \Rightarrow P173i(x,y)$ $AP27(x,y) \Rightarrow P182(x,y)$

E2 Temporal Entity

E2 Temporal Entity

AP28 occurs before (occurs after)

Range: Subproperty of: Quantification:

Domain:

many to many (0,n:0,n)

Scope note:

This property identifies the relative chronological sequence of two temporal entities.

It implies that a temporal gap exists between the end of A and the start of B. This property is only necessary if the relevant time spans are unknown (otherwise the relationship can be calculated).

E2 Temporal Entity. P183 ends before the start of (starts after the end of): E2 Temporal Entity

This property is the same as the "before / after" relationships of Allen's temporal logic (Allen, 1983).

This property is transitive.

Example:

• Early Bronze Age (E4) occurs before Late Bronze age (E4).

In First Order Logic:

 $AP28(x,y) \Rightarrow E2(x)$ $AP28(x,y) \Rightarrow E2(y)$ $AP28(x,y) \Rightarrow P183(x,y)$

AP29 appears in

Domain:

E55 Type

Range:

E4 Period

Quantification:

many-to-many (0,n:0,n)

Superproperty of:

E55 Type. AP30 restricted to: E4 Period E55 Type. AP31 typical for: E4 Period

Scope note:

This property associates a kind of object (documented as an instance of E55 Type) with an instance of E4 Period indicating that objects of this kind have been brought into existence during this period. The genesis of such objects may be the result of human, biological, geological or other processes. This property makes a weak statement about the distribution of the associated object kind in the archaeological record: that is, if the genesis of an object of the type can plausibly be assumed to fall within the genesis of the context within which it was found, then this property supports reasoning, ceteris paribus, that the genesis period of the context forms part of, or overlaps with, one of the instances of E4 Period in which the respective object type has appeared. Such weak statements may also be useful in the context of geological or paleontological observations. Stronger claims can be made using the properties *AP30 restricted to* and *AP31 typical for*.

Example:

The "Cycladic" figurine type (E55) *appears in* the Early Cycladic period (E4). (Sotirakopoulou, 2005)

AP30 restricted to

Domain:

Range:

Е55 Туре

E4 Period

Subproperty of:

E55 Type. AP29 appears in: E4 Period

Quantification:

many-to-many (0,n:0,n)

Scope note:

This property associates a kind of object (documented as an instance of E55 Type) with an instance of E4 Period indicating that objects of this kind have been generated exclusively in this period. This property makes a strong statement concerning the distribution of the associated object kind in the observed record: If the genesis of an object of this type can plausibly be assumed to fall within the genesis of the context in which it was found, then the statement made with this property would support reasoning, *ceteris paribus*, that the genesis period of the find context actually forms part of the related instance of E4 Period, or at least overlaps with it. In contrast, objects from previous periods may appear in a context because they are still in use, and objects from later periods may have been displaced into an older context. Weaker claims can be made using the properties *AP29 appears in* and *AP31 typical for*.

Example:

• The "Phylakopi I" and "Ayia Irini" (E55) types of Cycladic figurines are *restricted to* the Early Cycladic III period (E4). (Sotirakopoulou, 2005)

In First Order Logic:

 $AP30(x,y) \land AP30(x,z) \Rightarrow P132(y,z)$

AP31 typical for

Domain:	E55 Type
Range:	E4 Period
Subproperty of:	E55 Type. <u>AP29</u> appears in: E4 Period
Quantification:	many-to-many (0,n:0,n)
Scope note:	This property associates a kind of object (documented as an instance of E55 Type) with an instance of E4 Period indicating that objects of this kind have been generated in this period in significantly greater numbers and in wider distributions, than in other periods. This property makes a moderate statement concerning the distribution of the associated object kind in the observed record: If a "sufficient number" of objects of this type are found in a context, and their genesis can plausibly be assumed to fall within the genesis of the find context, then the statement made with this property would support reasoning, <i>ceteris paribus</i> , that the genesis period of the find context is likely to form part of the related instance of E4 Period, or at least overlap with it. "Sufficient number" means that the density of objects of this kind in the find context is compatible with the general density that this kind of object had during the associated period in contexts of a comparable nature and deposition history. A stronger claim can be made using <i>AP30 restricted to</i> while a weaker claim would use <i>AP29 appears in</i> .
Example:	• The "violin-shaped" (E55) type of Cycladic figurines is <i>typical for</i> the Early Cycladic I period (E4). (Sotirakopoulou, 2005)
AP32 discarde	d into (was discarded by)
Domain:	A1 Excavation Processing Unit
Range:	S11 Amount of Matter
Quantification:	many to many (0,n:0,n)

Scope note:

This property identifies the S11 Amount of Matter (e.g. a heap) into which material from an A1 Excavation Processing Unit is discarded.

The same instance of A1 Excavation Processing Unit may discard matter into multiple heaps, but also simply throw away the excavated matter without any order or exported to be deposited elsewhere, thereby breaking any close correspondence between the excavation and the deposit.

Examples:

•

The Excavation Processing Unit that excavated the Stratigraphic Volume Unit "(2)" (A1) *discarded into* the waste heap of the excavation (S11) –see Figure 4a.

Bibliography

Allen, J., F. (1983) 'Maintaining Knowledge about Temporal Intervals', *Association for Computing Machinery*, 26(11), pp. 832–843. doi:10.1145/182.358434.

Bietak, M. (1996) Avaris: the capital of the Hyksos; recent excavations at Tell el-Dab 'a. British Museum Press.

Doumas, C., Palyvou, C., Devetzi, A., and Boulotis, C. (2015) *Akrotiri, Thera 17th Century BC: A Cosmopolitan Harbour Town 3500 Years Ago: Lectures Presented at the One-day Colloquium Organized by the Centre Culturel Hellénique Paris, 30 October 2013.* Society for the Promotion of Studies on Prehistoric Thera.

Guzzo, P.G. (2015) 'Umberto Zanotti Bianco e l'esplorazione archeologica di Sibari', *Atti e Memorie della Società Magna Grecia*, *S.: IV*, 2014/2015, pp. 27–50. Available at: <u>http://digital.casalini.it/4213873</u>.

Harris, E.C. (1989) Principles of Archaeological Stratigraphy. 2nd ed. London: Academic Press.

Hiebel, G., Aspöck, E. and Kucera, M. (2017) 'Excavation Interface in CRMarchaeo?' *Presentation at the 38th joined meeting of the CIDOC CRM SIG and ISO/TC46/SC4/WG9 and the 31st FRBR - CIDOC CRM Harmonization meeting*, Heraklion, 4 April. Available at: https://www.cidoc-crm.org/sites/default/files/Excavation_Inference4CRMarchaeo.pdf (Accessed: 17 March 2024).

Historic England Excavation Recording Manual (2018). Available at: https://historicengland.org.uk/content/docs/research/historic-england-archaeological-recording-manual-2018/ (Accessed: 24 April 2023).

Hodder, I. (1999) The archaeological process: an introduction. Oxford: Blackwell.

Larsen, M. (2015) 'Adventures in the Ancient Lost City of the Rodents', *Ancient Southwest Texas Project – Texas State University; Ongoing archaeological research project in the Lower Pecos Canyolands of southwest Texas*, 19 March. Available at: https://aswtproject.wordpress.com/2015/03/19/adventures-in-the-ancient-lost-city-of-the-rodents/ (Accessed: 17 October 2017).

Maiuri, A. (1931) La Villa dei Misteri. Roma: Libreria dello Stato.

Marinatos, S. (1974) Ανασκαφαί Θήρας VI: (1972). Αθήνα: Εν Αθήναις Αρχαιολογική Εταιρεία.

Michailidou, A. (2001) Ακρωτήρι Θήρας: Η μελέτη των ορόφων στα κτίρια του οικισμού. Αθήνα: Εν Αθήναις Αρχαιολογική Εταιρεία (Βιβλιοθήκη της εν Αθήναις Αρχαιολογικής Εταιρείας, 212).

Norwegian Institute for Cultural Heritage Research (2017) 'Mysterious runic inscription found on archaeological excavation in Oslo'. Available at: <u>https://www.niku.no/en/2017/11/funn-mystisk-runeinnskrift-bispeborgen-oslo/</u> (Accessed: 15 March 2024).

Norwegian Institute for Cultural Heritage Research (2018) 'The Secrets of St. Clement's Church in Trondheim, Norway' <u>https://www.niku.no/2018/04/the-secrets-of-st-clements-church-in-trondheim-norway/</u> (Accessed: 16 March 2024).

Palyvou, C. (2005) Akrotiri Thera: An Architecture of Affluence 3,500 Years Old. INSTAP Academic Press (Prehistory Monographs).

Plutarch (1919) *Plutarch's Lives, Volume VII. With an English Translation by Bernadotte Perrin*. Cambridge, MA., Harvard University Press.: London, William Heinemann Ltd. Available at: http://data.perseus.org/citations/urn:cts:greekLit:tlg0007.tlg047.perseus-grc1:1.1 (Accessed: 17 January 2024). Romanelli, P. (1940) Tarquinia : la necropoli e il museo. Libreria Dello Stato.

Shaw, J.W. (1977) 'New Evidence for Aegean Roof Construction from Bronze Age Thera', *The University of Chicago Press*, 81(2), pp. 229–235. doi:https://doi.org/10.2307/503178.

Sotirakopoulou, P. (2005) *The "Keros Hoard": Myth or Reality? Searching for the lost pieces of a puzzle*. Athens: Kapon Editions.

Wikipedia (2023) 'Galgano Guidotti', *Wikipedia; The Free Encyclopedia*. Available at: <u>https://en.wikipedia.org/wiki/Galgano_Guidotti</u> (Accessed: 15 March 2024).

Wood, W.R. and Johnson, D.L. (1978) 'A Survey of Disturbance Processes in Archaeological Site Formation', *Advances in Archaeological Method and Theory*, 1, pp. 315–381. doi: <u>https://doi.org/10.1016/B978-0-12-003101-6.50015-9</u>.